

10913

Monterey Sq
beyond



N

Forsyth Park

N

Monterey Sq



N

Gordon St.

N



N

Forsyth Park

Gordon St.

Line



N

BULL ST. - SAVANNAH, GA. photos AP Jones

April 1991 Fox Consult. of walk + landscape impx.



A11 Gordon St ←



A11 Taylor St. →



N
b15 Taylor St ←



b15
d11 Gordon St ←



N
↖

Lane



N
↖

Jones St →



3 files - B.M. St - Swinburn

Monterey St. →
Taylor St. →

N
↖

Lane



N
↖

Jones St →



← LWHC →

↖ Madison Sq

N
↙

N
↘



Charlton St →



Line
↔



Charlton St →

A

AH

AH



← Harris St.



← Hilton



Harris St. →



← Lane S. of Harris St.

Hilton

N

Liberty St.
→

N

N

N



S
 AE
 S
 S
 N

Lane N. of Liberty St



→ BVM St. Lane N. of Liberty St



of St
 Hillm
 Liberty
 St.

Liberty St.

N



Lane N. of Liberty St.

of St
 Hillm
 W

7
1/2
B
H



↖ N

Perry School Perry Ch



Perry St.
←

↖ N

Hull St. ←



↖ N

Hull St. ←

Hilton →



↖ N

Perry St. ←



← Wright St
S. beyond

↔ N Oglethorpe St. ↔

"Bickelstaff Woodmont Regency" bricks being laid, as used by H. Jones at walks on Holston St. houses
 & copied by this contractor.



↔ N

↔ Lane N. of Oglethorpe

Presb. School Presb. Ch.



Presb. School

Lane S. of Presb. Ch., S. of Oglethorpe

↔ Oglethorpe (divided by plant strip)
 Presb. Ch.

↔ N



↔ N

905
Ball
St.



York St. ←

Slicks, "dead" machine-bricks (c.1980) to be removed per Mills Lane's request, of H. Jones Delight (all figures on Ball St.)

DZ

N.

Johnson St.
beyond



State St. ←




← Lane S. of York St

Oslethorpe
(divided)

N
X





←
Lane
W. of
State
St.

↔
Broughton
St.
(Main
old shopping St.)



P. Johnson Sq. beyond



↙


York St.
(S. of Wright Sq.)



↙

State St ↔

11 Oct 70
Bull St
Johnson



E Johnson St

Wright Sq beyond

Lane



Congress St. →

Wright St



N

Broughton St. →
(Main Shopping St.)



N

Lane N. of Wright Sq.



↗ N
 City hall
 (dome is
 behind trees)
 → Broughton St.



N
↘

→ Congress St. ↘



↗ N
 Broughton St. → ↘ N



Broughton
St. →

N
↘


→ Lane N. of Broughton St. ↘



N. of Forsyth Park

tree
roots

N
↓



± N. of Gaston St. near
Forsyth Park


MISCELL. PROBLEMS



N
→

Lane N. of State St.
Looking east

13.08.13
BWH St. - Savannah - April '91 H. Jones



N
→

Chippewa Sq. (not enough trash cans)



Photos Aug '93 HJ Jones
 E. side of Bull St.
 near park
 New paving, strips & planting



Compare w/ upper st. photo on p. 3 of 13
 f Bickertown Woodmould bricks, per HJ consultation
 & details (marking done by John Peter, Alb. Summerhays) NX

Copy-photo July '93 from a
 stereo-pair of, 1886
 Bull St. (what cross st?)
 Original - C.J. Matz, Huntsville, Al
 Copy sent to Mills Lane, Summerhays



Federal
 Parcel
 H&S,
 Parcel
 19'
 for
 space
 breath

July 14-12-6 - new Bickertown, track
 walk - now set & all the way
 to ... W of S
 No ... S' (7th ...)
 All this began w/ HJ using this on the walk
 at the 1810 F. Bull houses at Columbia Sq.