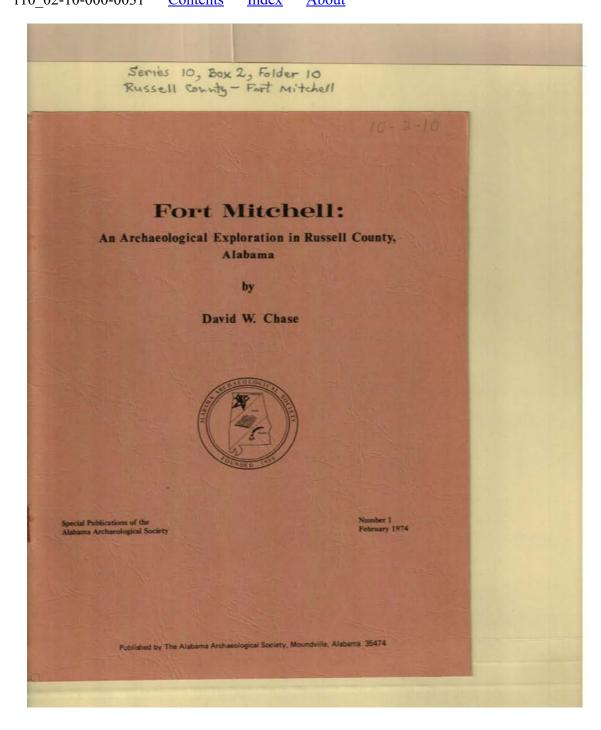
## Frances Cabaniss Roberts Collection: Series 10, Box 2, Folder 10Chase, David W. "Fort Mitchell - Russell County"Image 1r1002-10-000-0031ContentsIndexAbout



#### Names:

Alabama Archaeological

#### **Places:**

Moundville, AL

#### **Types:**

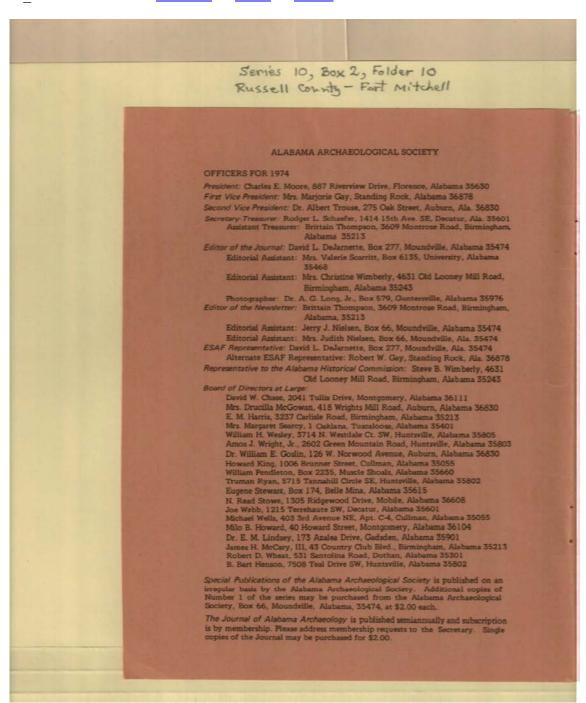
booklet

#### **Dates:**

February, 1974

Society Chase, David W. Fort Mitchell'

#### **Frances Cabaniss Roberts Collection:** Series 10, Box 2, Folder 10 Chase, David W. "Fort Mitchell - Russell County" Image 2 r10 02-10-000-0032 Contents About Index



#### Names:

DeJarnette, David L. Gay, Marjorie, Mrs. Gay, Robert W. Goslin, William E., Dr. Harris, E. M. Henson, B. Bart Howard, Milo B. King, Howard

booklet

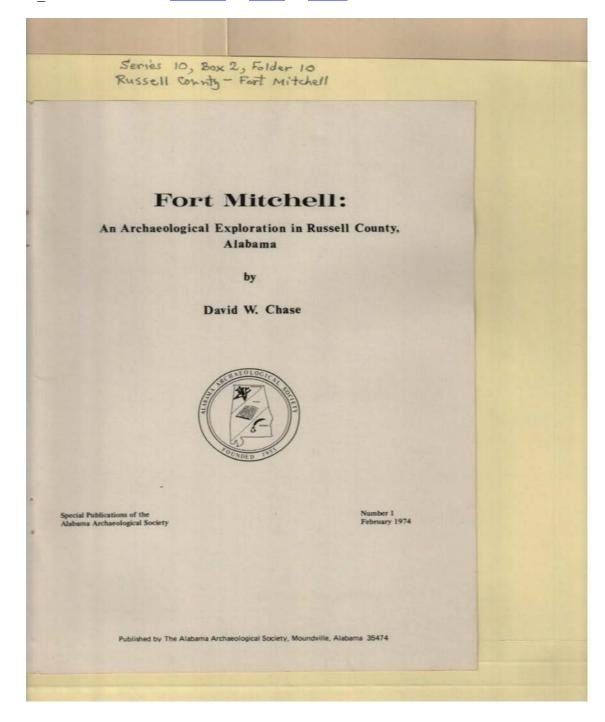
**Types:** 

Lindsey, E. M., Dr. Long, A.G., Jr., Dr. McCary, James H. McGowan, Drucilla, Mrs. Moore, Charles E. Nielsen, Jerry J. Nielsen, Judith, Mrs. Pendleton, William

Ryan, Truman Scarritt, Valerie, Mrs. Schaefer, Rodger L. Searcy, Margaret, Mrss. Stewart, Eugene Stowe, N. Read Trouse, Albert, Dr. Webb, Joe

Wells, Michael Wesley, William H. Wheat, Robert D. Wimberly, Christine, Mrs. Wimberly, Steve B. Wright, Amos J., Jr.

## Frances Cabaniss Roberts Collection: Series 10, Box 2, Folder 10Chase, David W. "Fort Mitchell - Russell County"Image 3r1002-10-000-0033ContentsIndexAbout



Names:

Chase, David W.

**Places:** 

Moundville, AL

### **Types:**

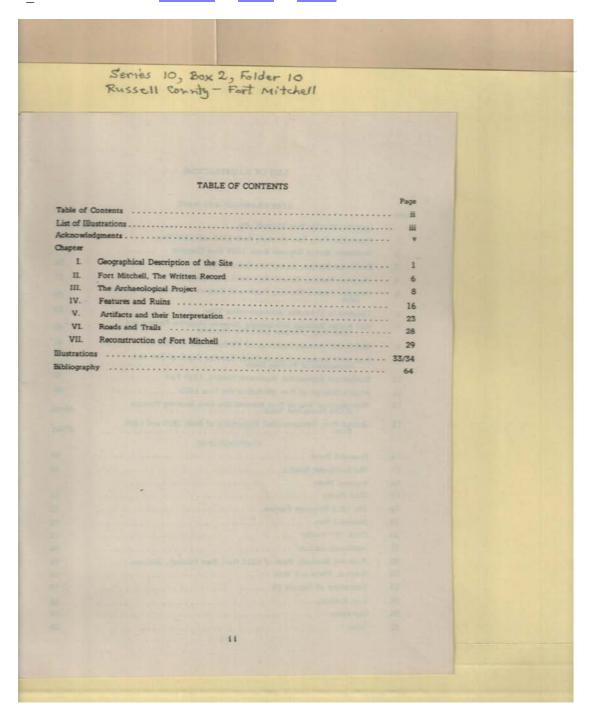
booklet

#### **Dates:**

February, 1974

Fort Mitchell'

## Frances Cabaniss Roberts Collection: Series 10, Box 2, Folder 10Chase, David W. "Fort Mitchell - Russell County"Image 4r1002-10-000-0034ContentsIndexAbout



Names:

Contents

Types: booklet

# Frances Cabaniss Roberts Collection: Series 10, Box 2, Folder 10Chase, David W. "Fort Mitchell - Russell County"Image 5r10\_02-10-000-0035ContentsIndexAbout

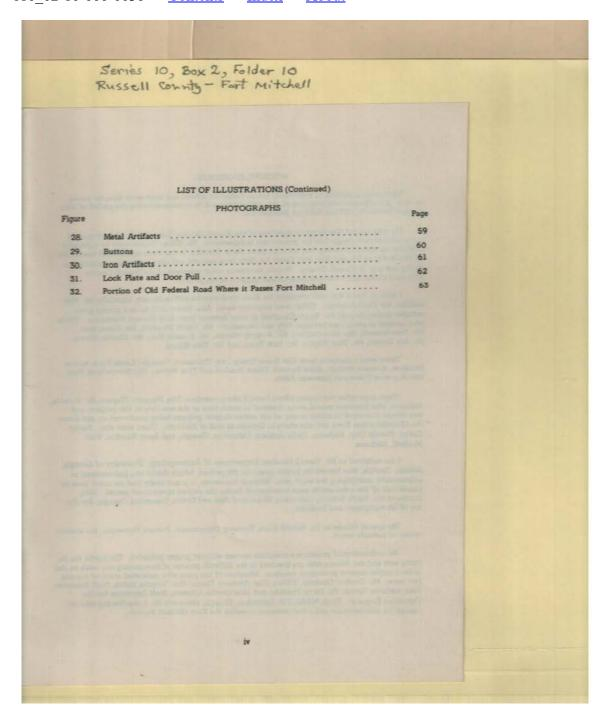
	Series 10, Box 2, Folder 10	
	Russell County - Fort Mitchell	
	LIST OF ILLUSTRATIONS	
	LINE DRAWINGS AND MAPS	
Figure	Lansies May for Day Markell Ale	Page
	Location Map for Fort Mitchell, Ala	and the second
1.	Excavation Plan, Fort Mitchell, Both 1813 and 1825 Forts Southwest Baston Exposed Ruin, 1825 Fort Complex	33/34
3.	Southwest Baston Exposed Ruin, 1025 Fort Complex	36
4	Magazine Feature, Ground Plan, 1813 Fort Complex.	37
5.	Magazine Feature, Ground Plan, 1915 Port Complex	37
	Logs	38
6.	Magazine in Cut-a-way Reconstruction View	39
7.	Wall Profile Showing Relationship Between Magazine Feature and "Wolf-Trap" Feature, 1813 Fort Complex	40
8.	Wall Profile showing Proximity of Ditches B and C, 1813 Fort	41
9.	Post Mold feature in Palisade Ditch Showing Depth of Post and Appearance of Footing Ditch	42
10.	Blockhouse Appearance, Southwest Bastion, 1825 Fort	43
11.	Artist's Concept of Fort Mitchell in the Year 1830	44
12.	Topographical Map of Fort Mitchell Site Area Showing Position of Old Roads and Trails	45/46
13.	Ground Plan, Recommended Restoration of Both 1813 and 1825 Forts	47/48
	PHOTOGRAPHS	
14.	Preserved Posts	49
15.	The Southwest Bastion	50
16.	Bayonet Blade	
17.	Glass Flasks	51
18.	The 1813 Magazine Feature	52
19.	Preserved Post	52
20.	Ditch "C" Profile	53
21.		54
22.		55
23.		50
25.		58
25.	Chinaware	58
20.		59
21.	iii	

Names:

Illustrations and Photographs

Types:

## Frances Cabaniss Roberts Collection: Series 10, Box 2, Folder 10Chase, David W. "Fort Mitchell - Russell County"Image 6r1002-10-000-0036ContentsIndexAbout

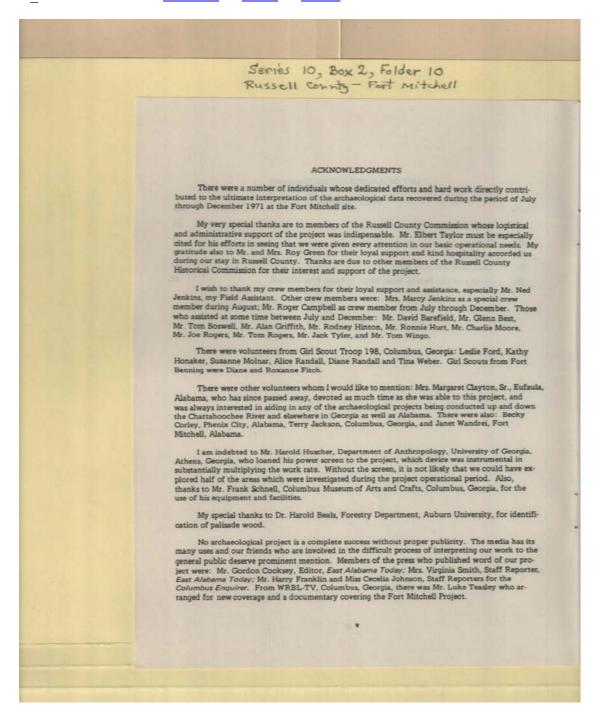


Names:

Illustrations and Photographs

#### **Types:**

### Frances Cabaniss Roberts Collection: Series 10, Box 2, Folder 10Chase, David W. "Fort Mitchell - Russell County"Image 7r1002-10-000-0037ContentsIndexAbout

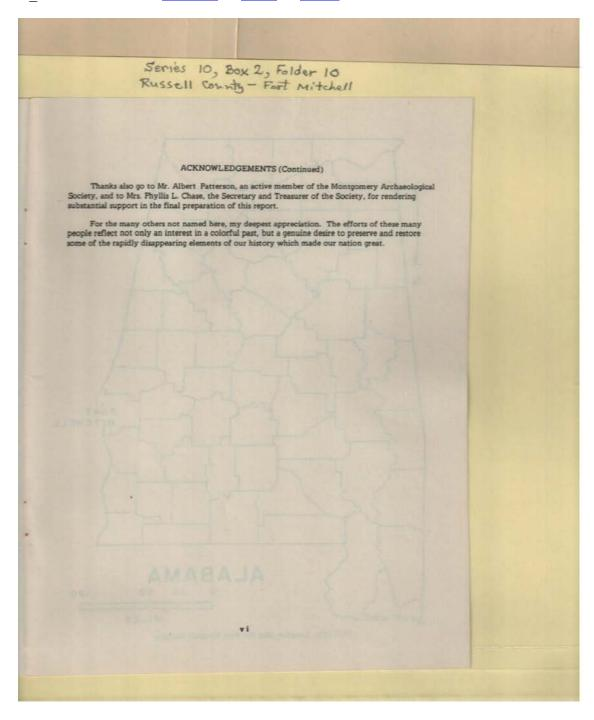


#### Names:

Barefield, David Beals, Harold Best, Glenn Boswell, Tom Campbell, Roger Clayton, Margaret, Sr., Mrs. Cooksey, Gordon Corley, Becky Ford, Leslie Franklin, Harry Green, Roy, Mr. & Mrs. Griffith, Alan Hinton, Ronnie Honaker, Kathy Huscher, Harold Jackson, Terry Jenkins, Marcy, Mrs. Jenkins, Ned Johnson, Cecelia, Miss Molnar, Suzanne Moore, Charlie Randall, Alice Randall, Diane Rogers, Joe Rogers, Tom Schnell, Frank Smith, Virginia, Mrs. Taylor, Elbert Teasley, Luke Tyler, Jack Wandrei, Janet Weber, Tina Wingo, Tom

#### **Types:**

## Frances Cabaniss Roberts Collection: Series 10, Box 2, Folder 10Chase, David W. "Fort Mitchell - Russell County"Image 8r1002-10-000-0038ContentsIndexAbout



#### Names:

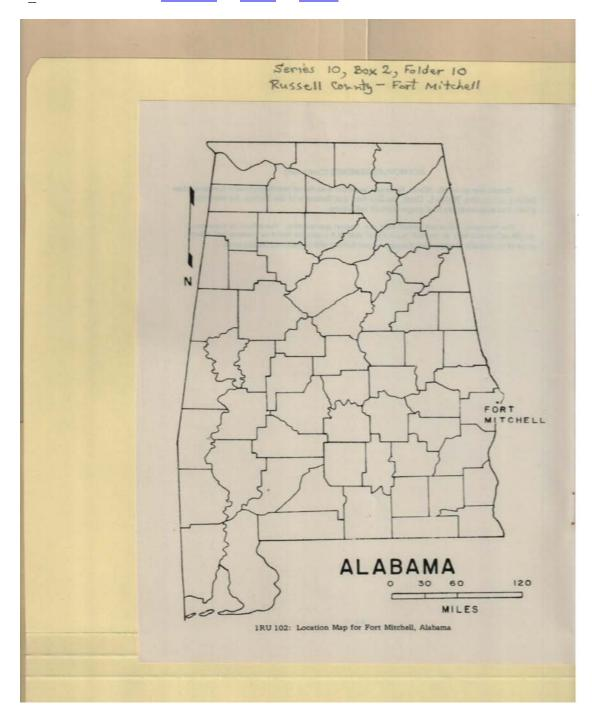
Chase, Phylliis, L, Mrs.

#### **Types:**

booklet

Patterson, Albert

# Frances Cabaniss Roberts Collection: Series 10, Box 2, Folder 10Chase, David W. "Fort Mitchell - Russell County"Image 9r10\_02-10-000-0039ContentsIndexAbout

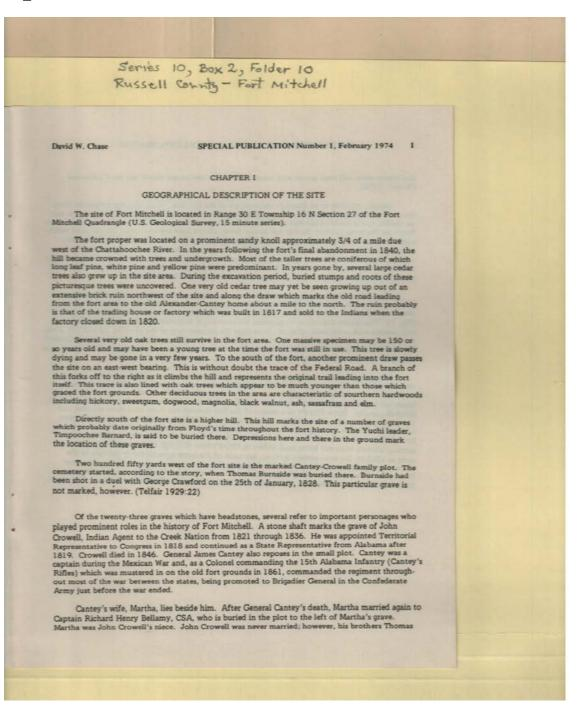


Names:

Alabama

Types: map

## Frances Cabaniss Roberts Collection: Series 10, Box 2, Folder 10Chase, David W. "Fort Mitchell - Russell County"Image 10r1002-10-000-0040ContentsIndexAbout



#### Names:

Alexander, Barnard, Timpoochee (Indian Leader)

#### **Places:**

Fort Mitchell, AL

#### **Types:**

booklet

#### Dates:

February, 1974

Bellamy, Richard Henry, Captain Burnside, Thomas Cantey, James, General Cantey, Martha Chase, David W. Crawford, George Crowell, John

# Frances Cabaniss Roberts Collection: Series 10, Box 2, Folder 10Chase, David W. "Fort Mitchell - Russell County"Image 11r10\_02-10-000-0041ContentsIndexAbout

Servies 10, Box 2, Folder 10
Russell County - Fort Mitchell
2 FORT MITCHELL: AN ARCHAEOLOGICAL EXPLORATION
and Henry were, and their graves with members of their families are also in the small enclosure (Walker, 1950).
Various ruins are to be found in the environs of the fort site. Many of these cannot be identi- fied and may have pertained to structures of the early settler period. The hospital ruin may be seen on the hill to the south of the fort where the burials have been described. Extensive ruin traces were found on the small knoll to the left just as one drives off the hard top road onto the dist road which leads to the site. These ruins may be those of the agency run by John Crowell, and of the tavern which was run by Thomas Crowell during the fort occupancy. Several smaller ruins nearer to the fort are the remains of barracks, offices, storage rooms and the like. Time did not permit excavation of these various ruins; however, this should be done in time in the interest of rounding out the com- plete picture of the site as it must have appeared during the military occupancy.
As a means of locating important points exposed during the actual excavation, the site was laid out on a north-south base line (actual bearing was 9 degrees ENE). Stake grid markers were then set in, one every ten feet, increasing numerically from west to east and from south to north (Fig. 1). This system enabled us to pinpoint the location of important finds or ruins within the grid pattern with a minimum of error. In making the contour map of the site (Fig. 12 and 13), some vertical datum point was needed. Since no bench mark bearing exact elevation data could be located near the site, a large tree located 210 feet from the mapping station, on a bearing of 228 degrees, was selected. An assumed elevation datum of 400 feet ASL was assigned to this point.
In applying vertical controls in actual excavation, only two zones were observed – Zone A which involved the humus layer and the underlying dark gray sands, and Zone B which began at the base of the dark sand overburden and extended downward. Artifacts were recovered from both zones but later studies indicated a ubiquitous mixing of what could be construed as <i>early</i> and <i>later</i> . Fort Mitchell periods. Since Floyd's occupation of the fort covered not more than three months, and the military occupation from 1825 on covered a period of fifteen years, it is understandable that most of the artifacts would pertain to the latter period. It must also be said that there was very little difference in the artifact types and styles in these two periods. Flat, white metal (pewter) military buttons were still being used widely in Floyd's time although they were being replaced as early as 1812 by the brass <i>domed</i> buttons, but most of the latter type probably did date to the Federal occupation – 1825 to 1840. Window glass, bricks, and most nails would be in the latter Federal period as well, since Floyd did not have much in the way of building supplies. This will further be discussed in that part of this paper entitled <i>Artifacts and Their Interpretation</i> , Chapter V.

#### Names:

Types:

Crowell, Henry

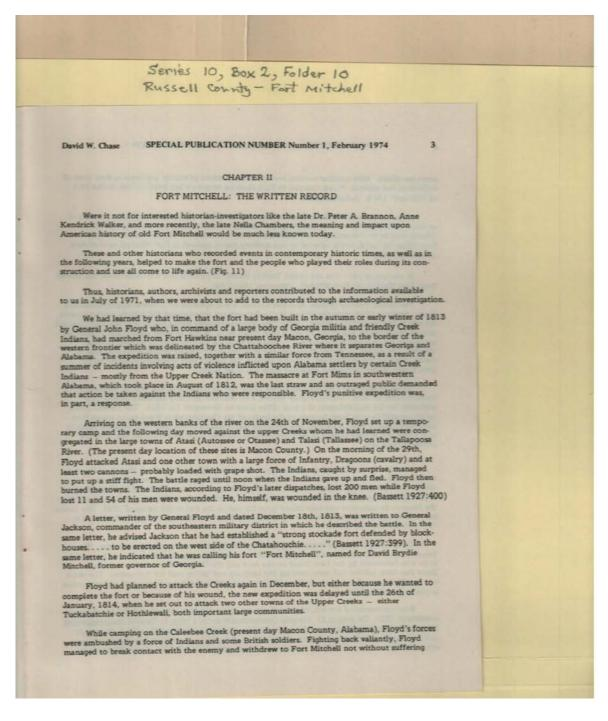
booklet

Crowell, John

Crowell, Thomas

Floyd,

### Frances Cabaniss Roberts Collection: Series 10, Box 2, Folder 10Chase, David W. "Fort Mitchell - Russell County"Image 12r1002-10-000-0042ContentsIndexAbout



#### Names:

Bassett, Brannon, Peter A., Dr.

#### **Types:**

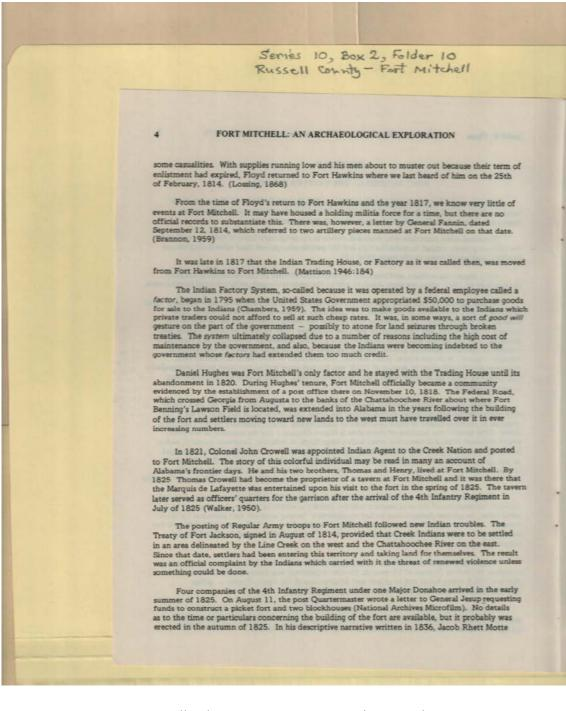
booklet

#### **Dates:**

February, 1974

Chambers, Nella Chase, David W. Floyd, John, General Jackson, General Mitchell, David Brydie Walker, Anne Kendrick

### Frances Cabaniss Roberts Collection: Series 10, Box 2, Folder 10Chase, David W. "Fort Mitchell - Russell County"Image 13r1002-10-000-0043ContentsIndexAbout



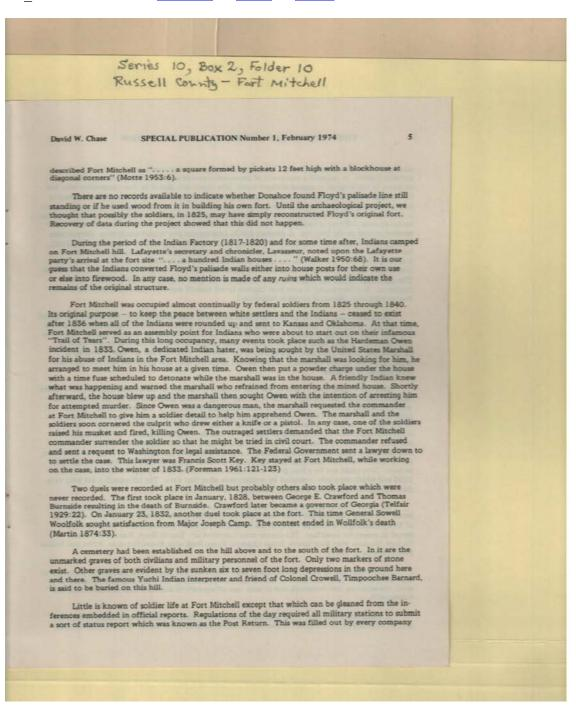
### Names:

**Types:** 

booklet

Brannon, Chambers, Crowell, Henry Crowell, John, Colonel Crowell, Thomas Donahoe, Major Fannin, General Floyd, Hughes, Daniel Jesup, General Motte, Jacob Rhett Walker, de Lafayette, Marquis

### Frances Cabaniss Roberts Collection: Series 10, Box 2, Folder 10Chase, David W. "Fort Mitchell - Russell County"Image 14r1002-10-000-0044ContentsIndexAbout



#### Names:

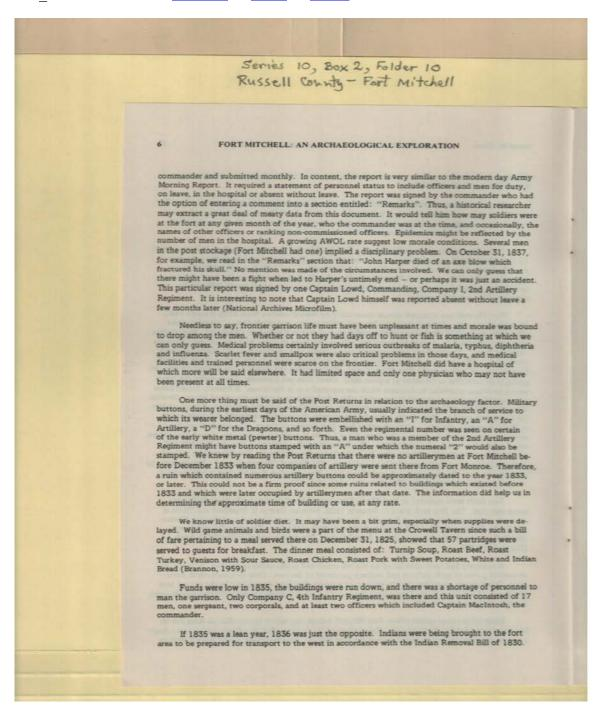
Barnard, Timpoochee (Indian Leader) Burnside, Thomas Camp, Joseph, Major Crawford, George E.

#### **Types:**

booklet

Crowell, Colonel Donahoe, Floyd, Key, Francis Scott Lafayette, Lavasseur, Martin, Owen, Hardeman Telfair, Walker, Woolfolk, Sowell, General

### Frances Cabaniss Roberts Collection: Series 10, Box 2, Folder 10Chase, David W. "Fort Mitchell - Russell County"Image 15r1002-10-000-0045ContentsIndexAbout



#### Names:

Brannon,

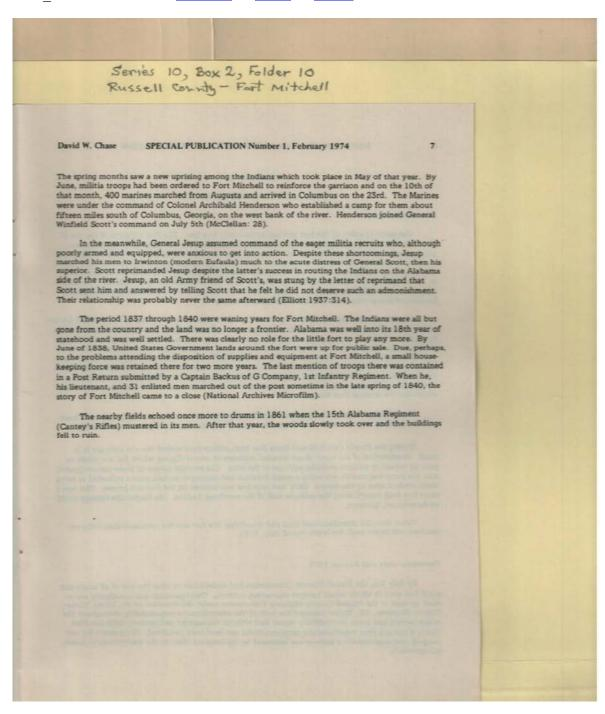
Harper, John

Lowd, Captain

MacIntosh, Captain

Types: booklet

### Frances Cabaniss Roberts Collection: Series 10, Box 2, Folder 10Chase, David W. "Fort Mitchell - Russell County"Image 16r1002-10-000-0046ContentsIndexAbout



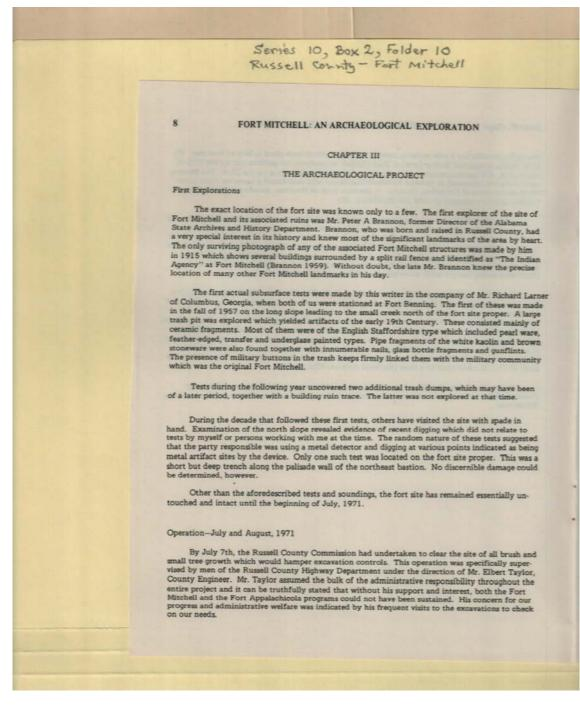
#### Names:

Backus, Captain Elliott, Henderson, Archibald, Colonel Jesup, General

Scott, Winfield, General

Types: booklet

## Frances Cabaniss Roberts Collection: Series 10, Box 2, Folder 10Chase, David W. "Fort Mitchell - Russell County"Image 17r1002-10-000-0047ContentsIndexAbout



#### Names:

**Types:** 

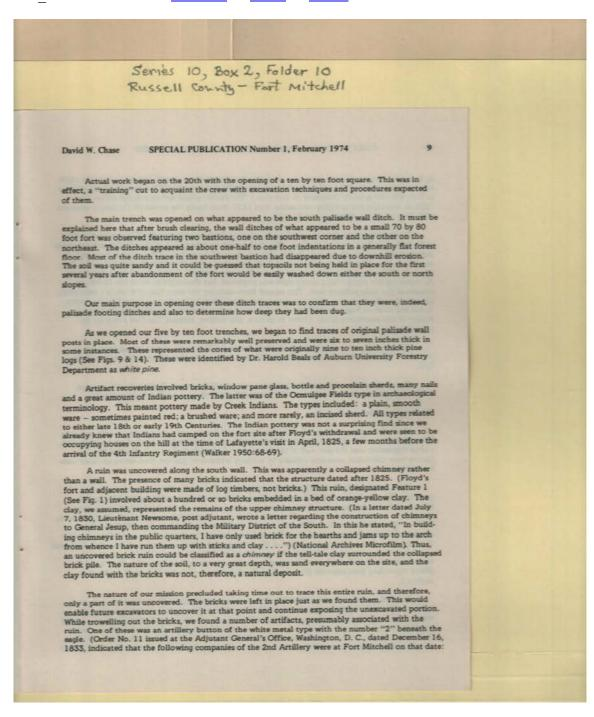
booklet

Brannon, Peter A.

Larner, Richard

Taylor, Elbert

### Frances Cabaniss Roberts Collection: Series 10, Box 2, Folder 10Chase, David W. "Fort Mitchell - Russell County"Image 18r1002-10-000-0048ContentsIndexAbout



#### Names:

Beals, Harold, Dr. Chase, David W.

#### **Types:**

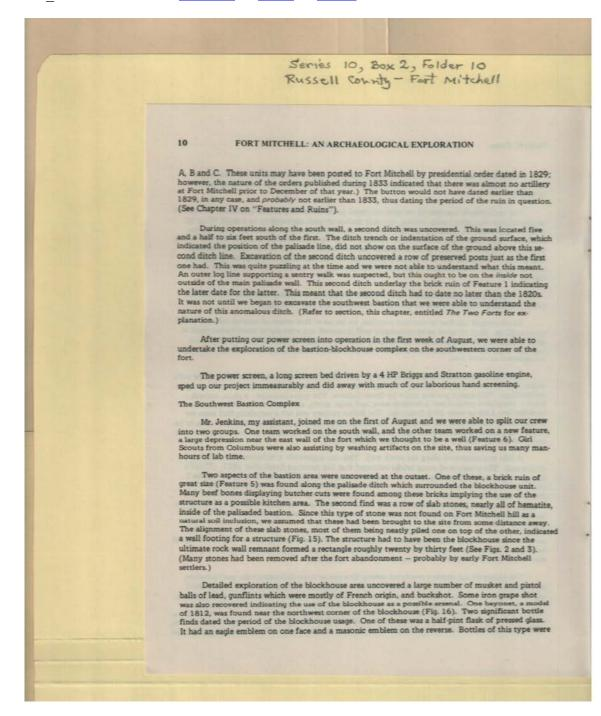
booklet

#### Dates:

February, 1974

Floyd, Jesup, General Newsome, Lt. Walker,

### Frances Cabaniss Roberts Collection: Series 10, Box 2, Folder 10Chase, David W. "Fort Mitchell - Russell County"Image 19r1002-10-000-0049ContentsIndexAbout

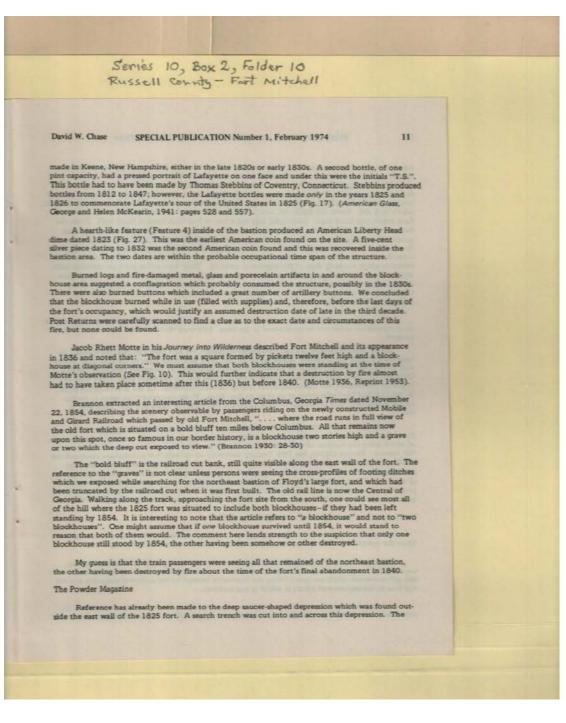


#### Names:

Jenkins,

#### Types: booklet

### Frances Cabaniss Roberts Collection: Series 10, Box 2, Folder 10Chase, David W. "Fort Mitchell - Russell County"Image 20r1002-10-000-0050ContentsIndexAbout



#### Names:

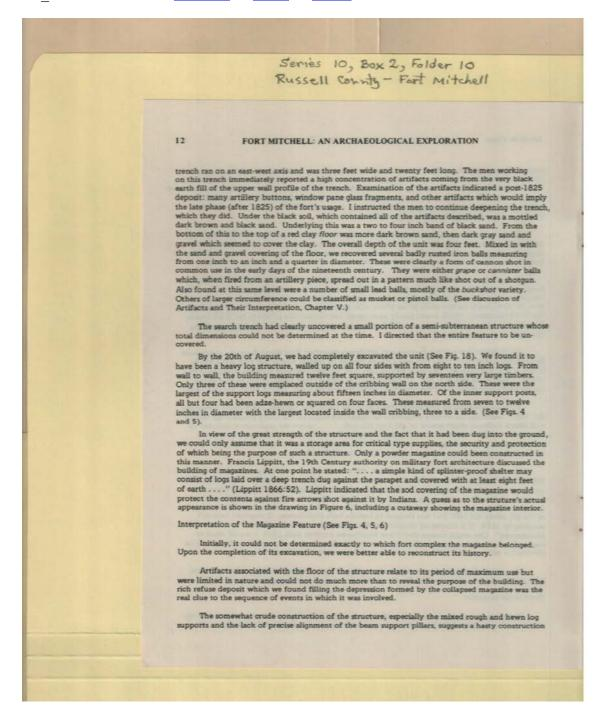
Brannon, Floyd,

Types:

booklet

Lafayette, McKearin, George McKearin, Helen Motte, Jacob Rhett Stebbins, Thomas

### Frances Cabaniss Roberts Collection: Series 10, Box 2, Folder 10Chase, David W. "Fort Mitchell - Russell County"Image 21r1002-10-000-0051ContentsIndexAbout

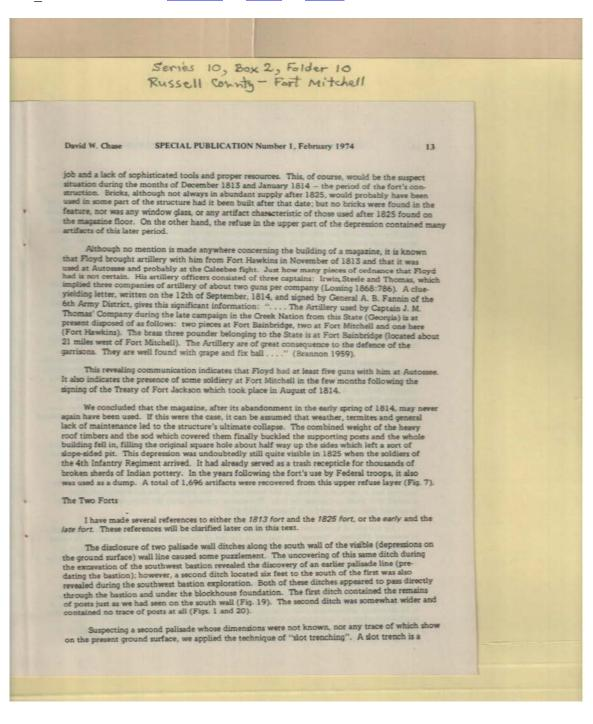


#### Names:

Lippitt, Francis

#### **Types:**

### Frances Cabaniss Roberts Collection: Series 10, Box 2, Folder 10Chase, David W. "Fort Mitchell - Russell County"Image 22r1002-10-000-0052ContentsIndexAbout



#### Names:

Brannon, Chase, David W.

General Floyd,

Fannin, A. B.,

Irwin, Captain Steele, Captain Thomas, J. M., Captain

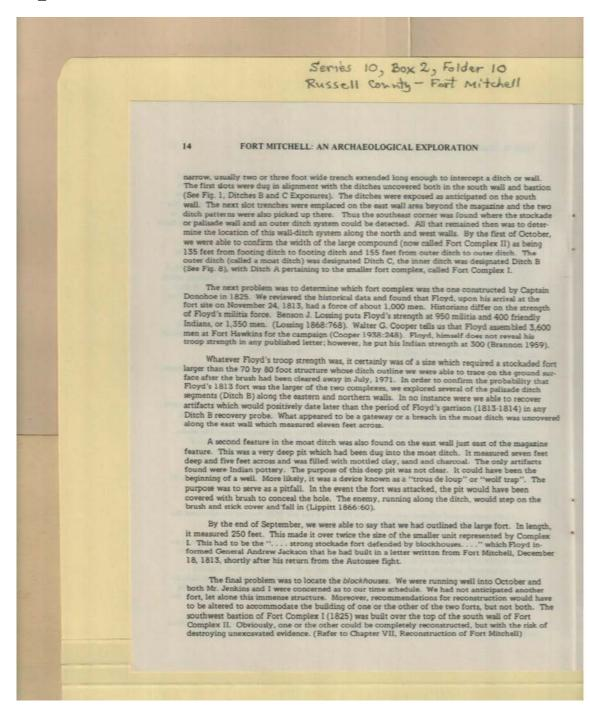
#### **Types:**

booklet

#### **Dates:**

February, 1974

## Frances Cabaniss Roberts Collection: Series 10, Box 2, Folder 10Chase, David W. "Fort Mitchell - Russell County"Image 23r1002-10-000-0053ContentsIndexAbout



#### Names:

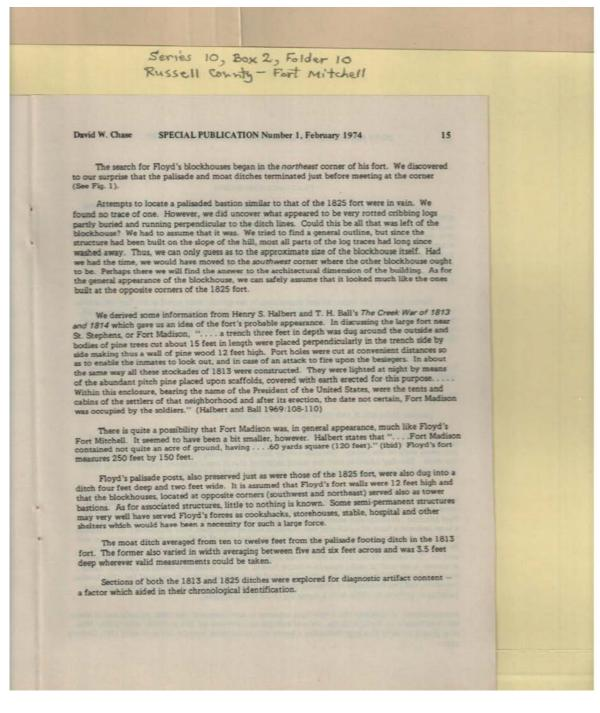
Cooper, Walter G. Donohoe, Captain Floyd,

#### **Types:**

booklet

Jackson, Andrew, General Jenkins, Lippitt, Lossing, Benson J.

### Frances Cabaniss Roberts Collection: Series 10, Box 2, Folder 10Chase, David W. "Fort Mitchell - Russell County"Image 24r1002-10-000-0054ContentsIndexAbout



#### Names:

Ball, T. H. Chase, David W.

#### **Types:**

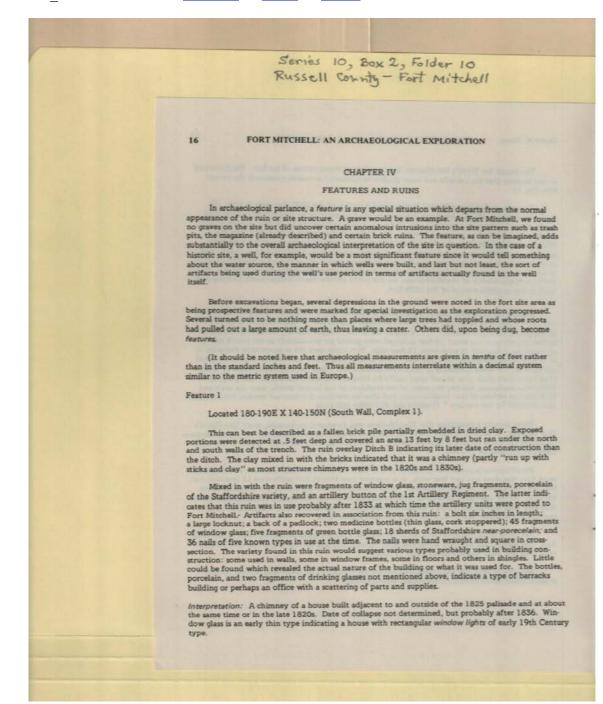
booklet

#### Dates:

February, 1974

Floyd, Fort Madison, Halbert, Henry S.

### Frances Cabaniss Roberts Collection: Series 10, Box 2, Folder 10Chase, David W. "Fort Mitchell - Russell County"Image 25r1002-10-000-0055ContentsIndexAbout

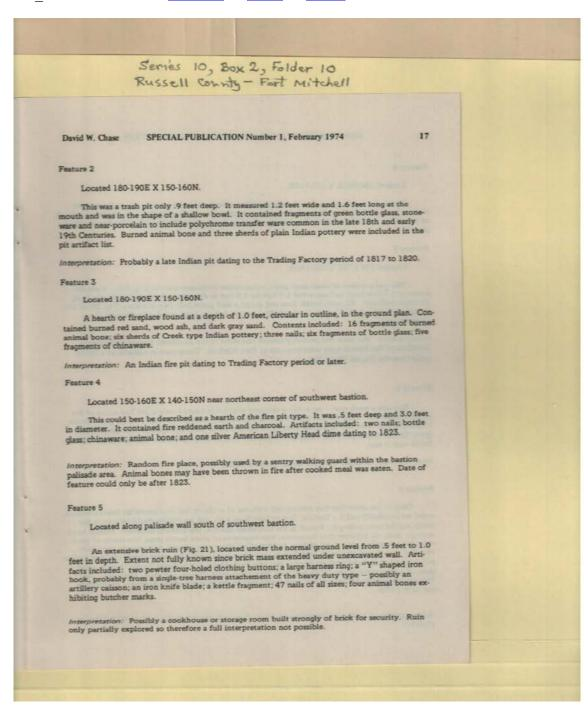


#### Names:

Features & Ruins

#### **Types:**

### Frances Cabaniss Roberts Collection: Series 10, Box 2, Folder 10Chase, David W. "Fort Mitchell - Russell County"Image 26r1002-10-000-0056ContentsIndexAbout

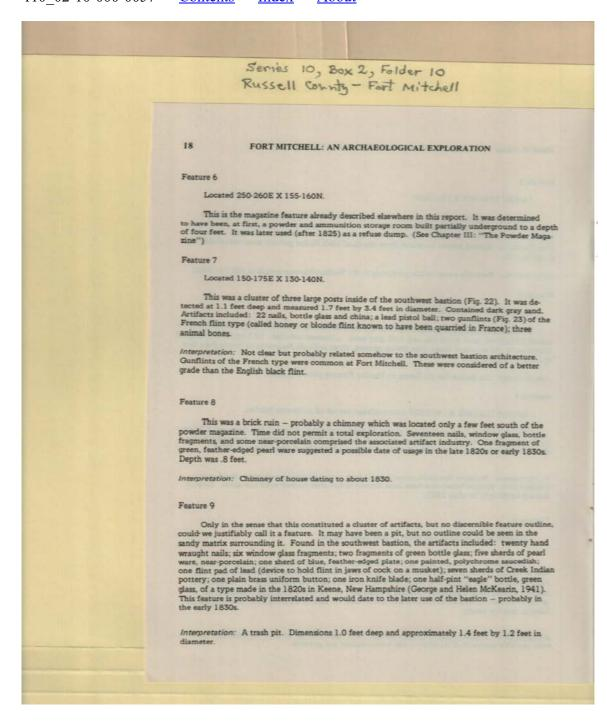


#### Names:

Features & Ruins

#### **Types:**

### Frances Cabaniss Roberts Collection: Series 10, Box 2, Folder 10Chase, David W. "Fort Mitchell - Russell County"Image 27r1002-10-000-0057ContentsIndexAbout



McKearin, Helen

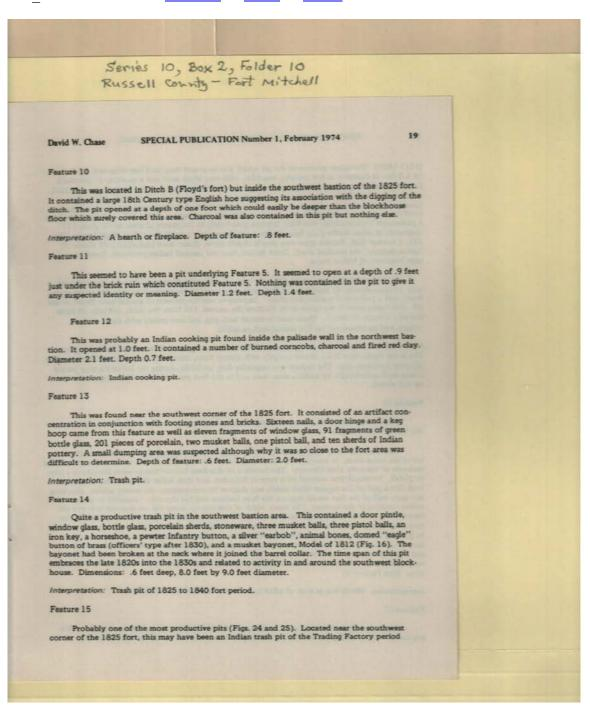
McKearin, George

#### Names:

Features & Ruins

**Types:** 

### Frances Cabaniss Roberts Collection: Series 10, Box 2, Folder 10Chase, David W. "Fort Mitchell - Russell County"Image 28r1002-10-000-0058ContentsIndexAbout

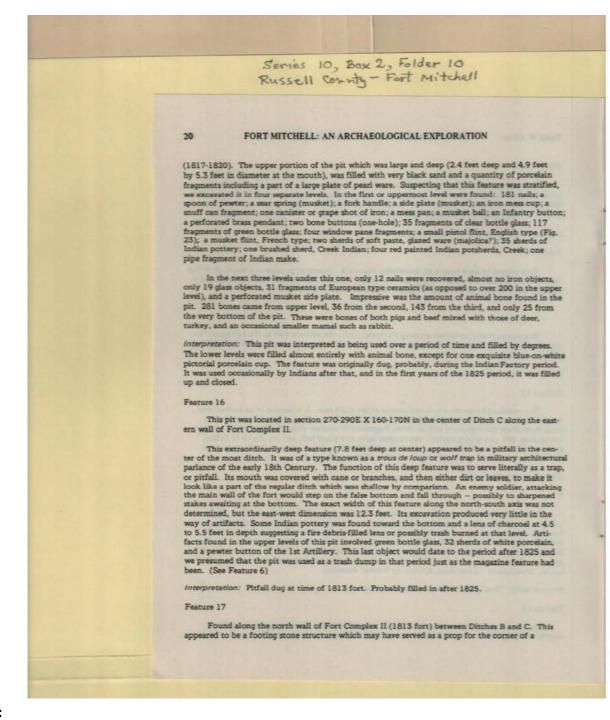


#### Names:

Features & Ruins

#### **Types:**

### Frances Cabaniss Roberts Collection: Series 10, Box 2, Folder 10Chase, David W. "Fort Mitchell - Russell County"Image 29r1002-10-000-0059ContentsIndexAbout

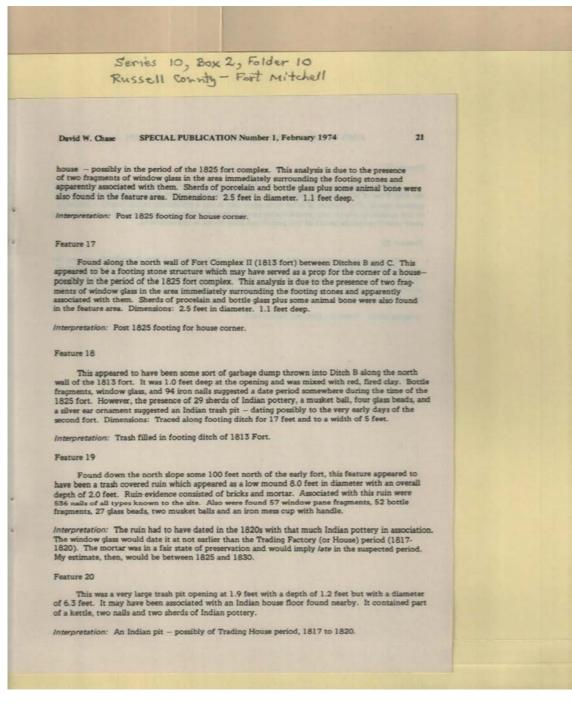


Names:

Features & Ruins

#### **Types:**

### Frances Cabaniss Roberts Collection: Series 10, Box 2, Folder 10Chase, David W. "Fort Mitchell - Russell County"Image 30r1002-10-000-0060ContentsIndexAbout



Names:

Chase, David W.

Types:

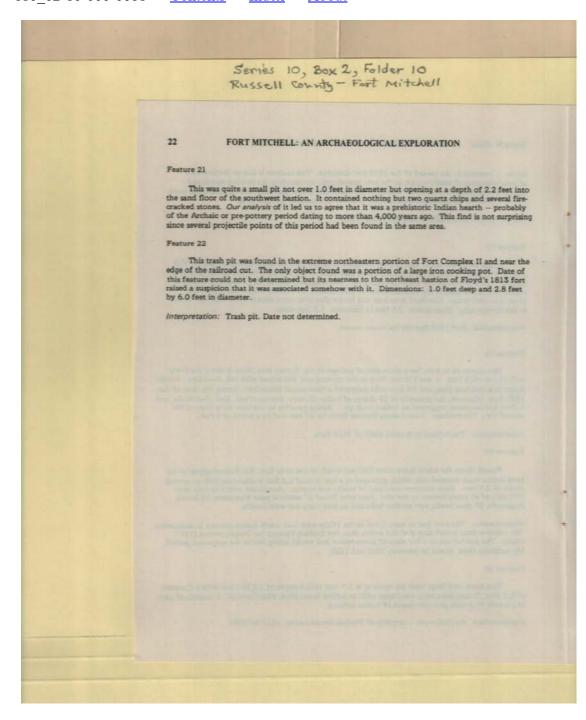
booklet

#### **Dates:**

February, 1974

Features & Ruins

### Frances Cabaniss Roberts Collection: Series 10, Box 2, Folder 10Chase, David W. "Fort Mitchell - Russell County"Image 31r1002-10-000-0061ContentsIndexAbout

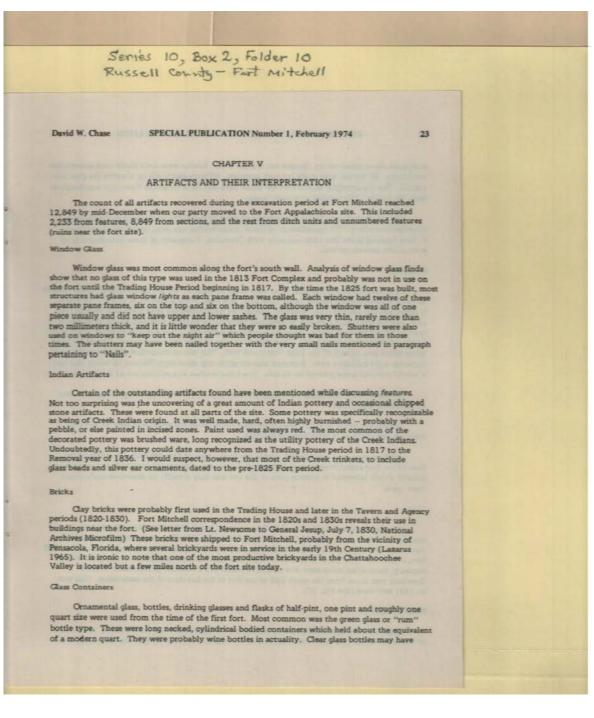


Names:

Features & Ruins

#### **Types:**

### Frances Cabaniss Roberts Collection: Series 10, Box 2, Folder 10Chase, David W. "Fort Mitchell - Russell County"Image 32r1002-10-000-0062ContentsIndexAbout



#### Names:

Artifacts Chase, David W.

#### Types:

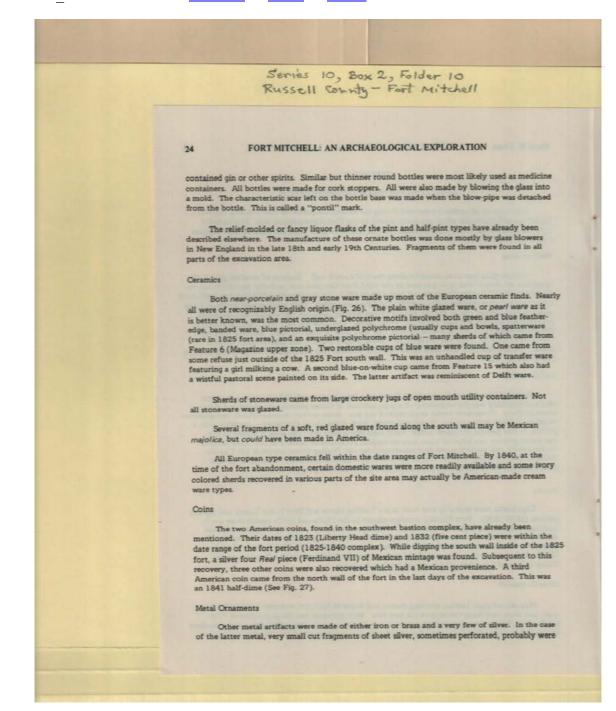
booklet

#### Dates:

February, 1974

Jesup, General Lazarus, Newsome, Lt.

### Frances Cabaniss Roberts Collection: Series 10, Box 2, Folder 10Chase, David W. "Fort Mitchell - Russell County"Image 33r1002-10-000-0063ContentsIndexAbout

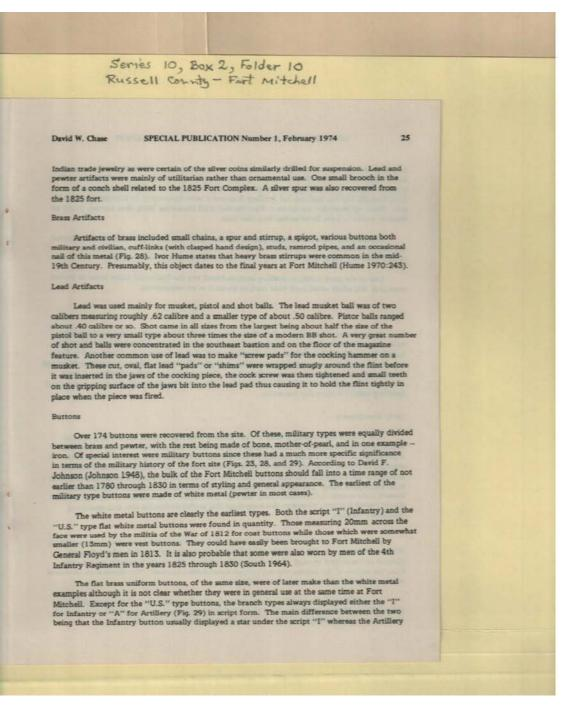


#### Names:

Artifacts

#### Types: booklet

### Frances Cabaniss Roberts Collection: Series 10, Box 2, Folder 10Chase, David W. "Fort Mitchell - Russell County"Image 34r1002-10-000-0064ContentsIndexAbout



Names:

Chase, David W.

Floyd, General

Hume, Ivor

Johnson, David F.

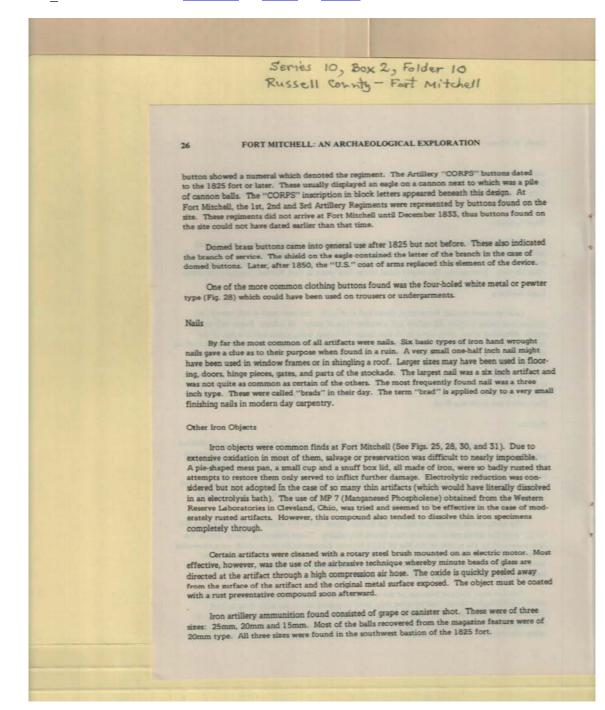
### **Types:**

booklet

#### **Dates:**

February, 1974

### Frances Cabaniss Roberts Collection: Series 10, Box 2, Folder 10Chase, David W. "Fort Mitchell - Russell County"Image 35r1002-10-000-0065ContentsIndexAbout

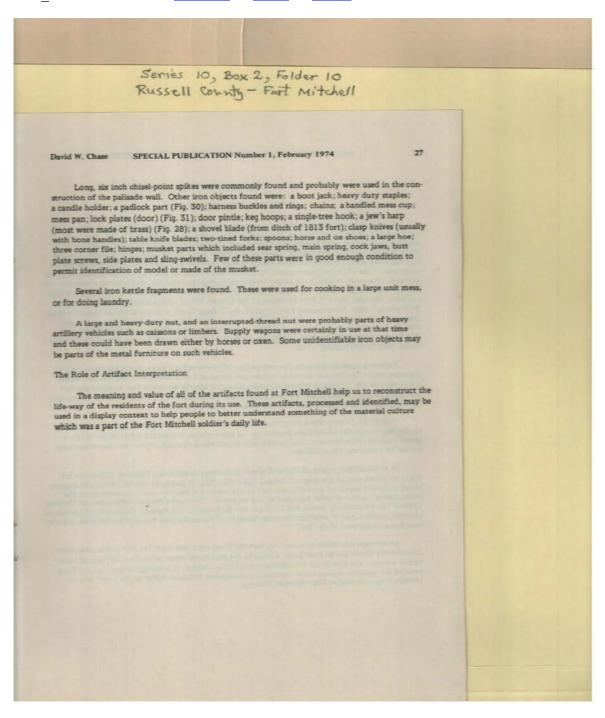


#### Names:

Artifacts

#### Types: booklet

### Frances Cabaniss Roberts Collection: Series 10, Box 2, Folder 10Chase, David W. "Fort Mitchell - Russell County"Image 36r1002-10-000-0066ContentsIndexAbout



Names:

Artifacts

**Types:** 

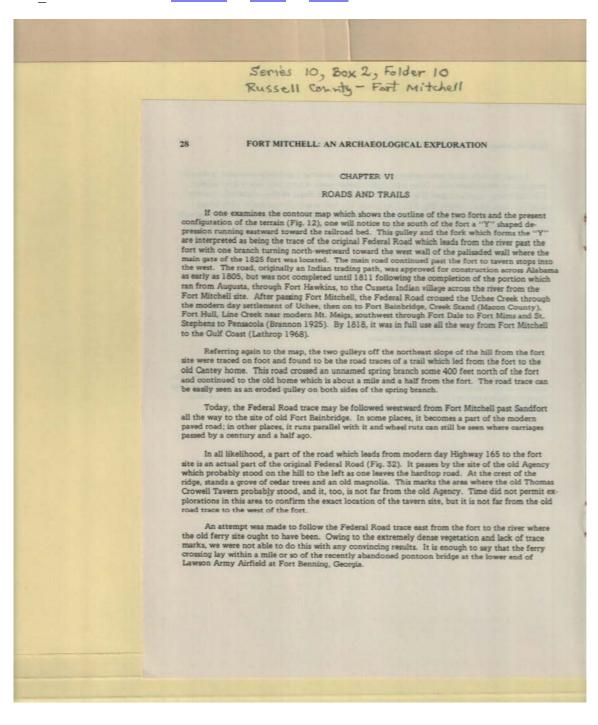
booklet

#### Dates:

February, 1974

Chase, David W.

## Frances Cabaniss Roberts Collection: Series 10, Box 2, Folder 10Chase, David W. "Fort Mitchell - Russell County"Image 37r1002-10-000-0067ContentsIndexAbout



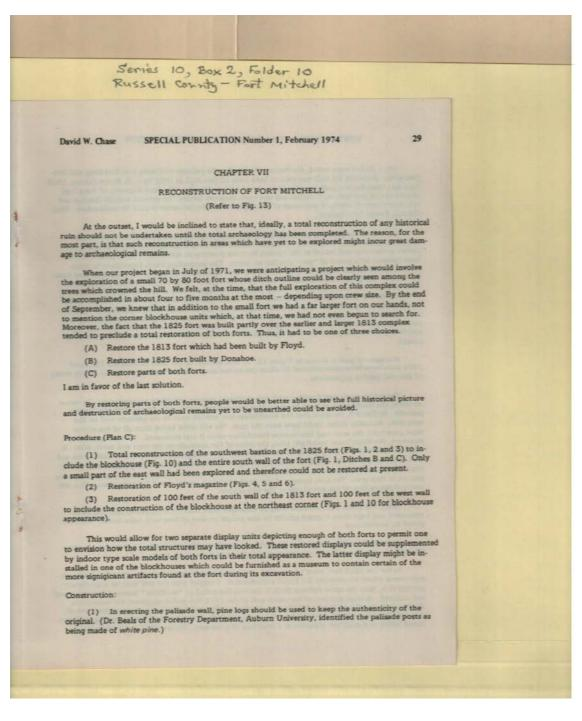
#### Names:

Brannon, Cantey, Crowell, Thomas Lathrop,

Roads and Trails

Types: booklet

## Frances Cabaniss Roberts Collection: Series 10, Box 2, Folder 10Chase, David W. "Fort Mitchell - Russell County"Image 38r1002-10-000-0068ContentsIndexAbout



#### Names:

Beals, Dr. Chase, David W.

### **Types:**

booklet

### Dates:

February, 1974

Donahoe, Floyd, Reconstruction of Fort Mitchell

## Frances Cabaniss Roberts Collection: Series 10, Box 2, Folder 10Chase, David W. "Fort Mitchell - Russell County"Image 39r1002-10-000-0069ContentsIndexAbout

Series 10, Box 2, Folder 10 Russell County - Fort Mitchell 30 FORT MITCHELL: AN ARCHAEOLOGICAL EXPLORATION (2) As has been noted, the footing ditches for the palisade wall were four feet deep and two feet wide. Since the log wall was seen to have been 12 feet high in 1830 by J. R. Motte (Motte, 1953 Reprint), then the restored logs should be cut to 16 foot lengths. The base diameter of these logs should not be less than eight inches and not more than ten inches. To prevent termite damage and rot, some form of standard treatment of the explosed and buried wood should be undertaken. Also, the logs should be debarked. (3) In reconstructing the magazine unit, the original must be re-excavated (has been back-filled) to the four foot deep floor. The inner walls would be cribbed up with pine logs about eight inches in diameter and joined at the corners by cross-grooving or notching. The original floor had been covered with gravel of "pea" size but no larger. The supporting beam dimensions in cross-section can be seen in Figure 5. It is not known how high above the ground the magazine may have been built. My guess is that it may not have been much more than three feet above ground level. This would permit about a six foot ceiling clearance inside, and only a very tall person would have to stoop slightly to enter and walk around in it. The roof should be sodded over to a depth of not less than six to eight inches. Thus the actual appearance would be faithfully represented. The sod roof was standard on all frontier fort magazines to protect the contents from being ignited by fire arrows (Lippitt 1866:61). I would suggest a vinyl covering over the roof timbers before the sod is added to prevent damp rot. Also, all wood should be treated with rot and termite repellent compound. A suggested plan is shown in Figure 13. In this, enough of the walls of both the 1813 and 1825 forts have been reconstructed to allow one to envision what the entire fort looked like in terms of size a The entire south wall together with the southwest bastion should be reconstructed. In reconstructing the blockhouse, it must be noted that the west and north walls fare in with the bastion pailsade. In figure 5, we show that the blockhouse was erected *next* to the palisade wall on the west side. Actually, either could have been the case. We will never know since all of the stones were gone from the west wall blockhouse foundation when it was excavated. In the suggested restoration, the blockhouse wall itself takes the place of the stockade on the west and north sides. It will also be noted that the palisade of the bastion does not completely surround the blockhouse and that there is a gap on the east side. This is because we could find no trace of a palisade wall on the east side. It might be that this was a large gateway into the bastion and no pickets were put into the ground in that area. The four corners of the small 1825 fort are proposed for restoration. This will give visitors an idea of the actual size of the fort proper. Along the south wall, we uncovered an extensive brick ruin. It is suggested that this be re-excavated and kept as an *in place* exhibit to give people an idea of how such ruins looked when posed by archaeology. In order to facilitate re-excavation, this ruin together with certain other features on the site (magazine) were covered with construction plastic before being back-filled. As for the 1813 fort, most of our work was concentrated along the east wall and in the north-east corner where we searched for Floyd's blockhouse. I suggest that the east wall, or a significant portion of it, plus the outer defense ditch to include the pitfall or "wolftrap" feature be re-excavated and restored. A small portion of the north wall of the 1813 fort is also suggested for restoration. No ideas can be offered for the blockhouse which probably was built on top of the ground and all, or most all, of the original logwork has long since vanished. Some traces of buried footing logs were found which suggested the presence of a structure of some sort. We are quite certain that this re-

Floyd,

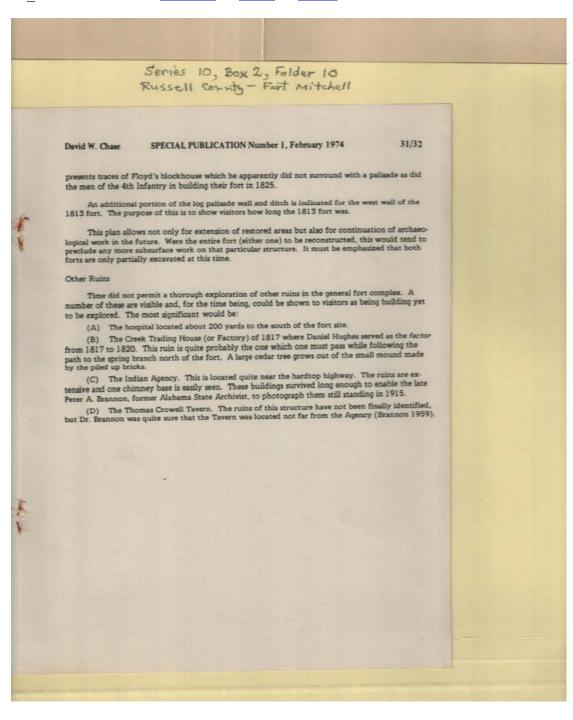
Names:

Lippitt,

Motte, J. R.

Types: booklet

## Frances Cabaniss Roberts Collection: Series 10, Box 2, Folder 10Chase, David W. "Fort Mitchell - Russell County"Image 40r1002-10-000-0070ContentsIndexAbout



#### Names:

Brannon, Peter A., Dr.

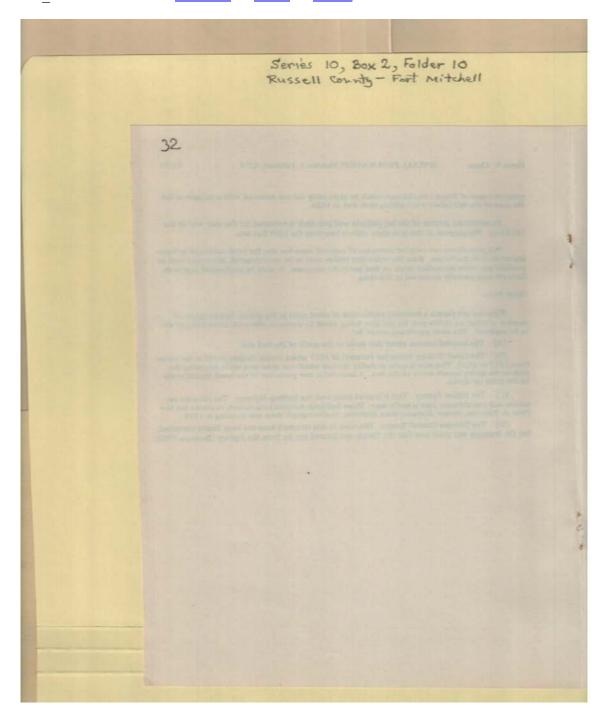
#### **Types:**

booklet

#### Dates:

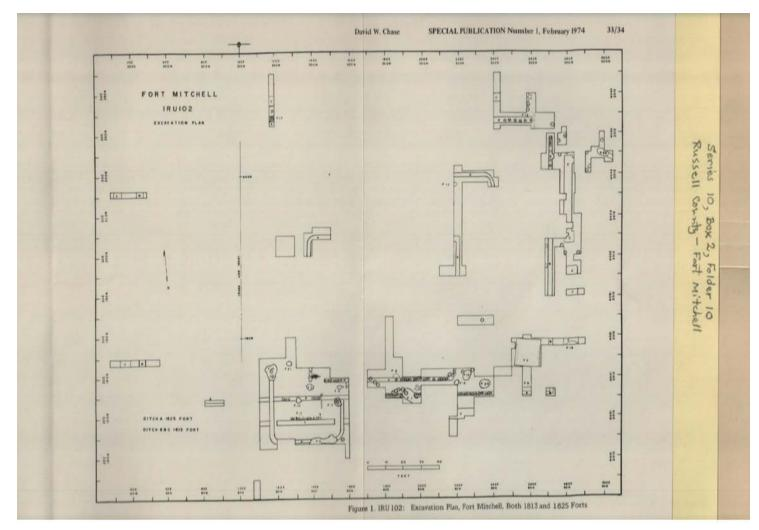
February, 1974

Chase, David W. Crowell, Thomas Floyd, Hughes, Daniel Frances Cabaniss Roberts Collection: Series 10, Box 2, Folder 10Chase, David W. "Fort Mitchell - Russell County"Image 41r10\_02-10-000-0071IndexAbout



Types: blank

## Frances Cabaniss Roberts Collection: Series 10, Box 2, Folder 10Chase, David W. "Fort Mitchell - Russell County"Image 42r10\_02-10-000-0072ContentsIndexAbout



### Names:

Chase, David W.

Fort Mitchell, 1813 & 1825 Forts

drawing

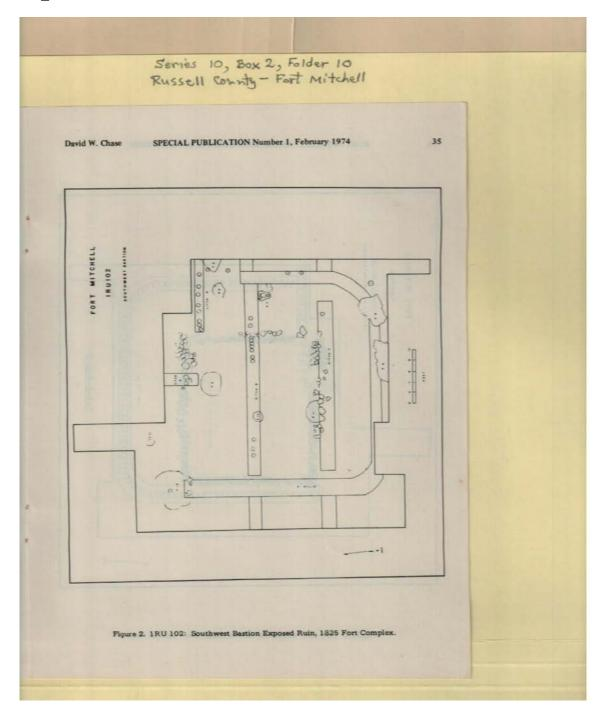
## **Types:**

booklet

## Dates:

Feb 01, 1974

## Frances Cabaniss Roberts Collection: Series 10, Box 2, Folder 10Chase, David W. "Fort Mitchell - Russell County"Image 43r10\_02-10-000-0073ContentsIndexAbout



### Names:

Chase, David W.

**Types:** 

booklet

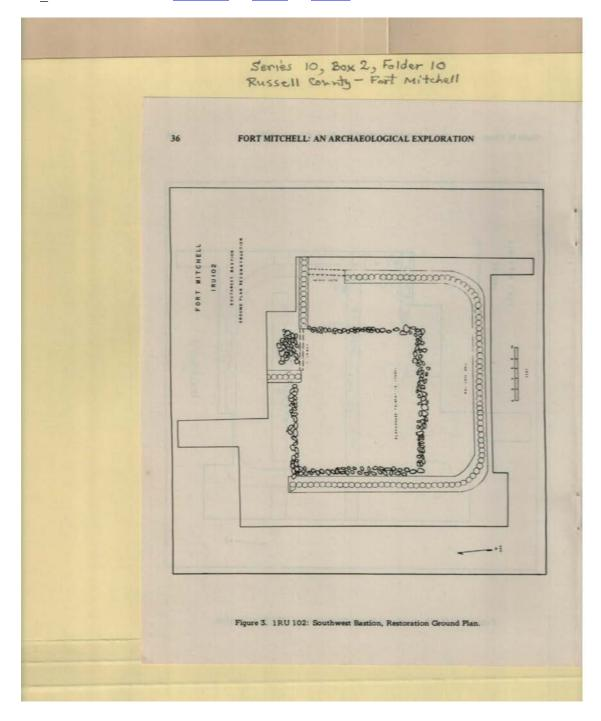
## drawing

**Exposed Ruin** 

### **Dates:**

Feb 01, 1974

## Frances Cabaniss Roberts Collection: Series 10, Box 2, Folder 10Chase, David W. "Fort Mitchell - Russell County"Image 44r10\_02-10-000-0074ContentsIndexAbout




## Names:

Ground Plan

## **Types:**

## Frances Cabaniss Roberts Collection: Series 10, Box 2, Folder 10Chase, David W. "Fort Mitchell - Russell County"Image 45r1002-10-000-0075ContentsIndexAbout



### Names:

Ground Plan

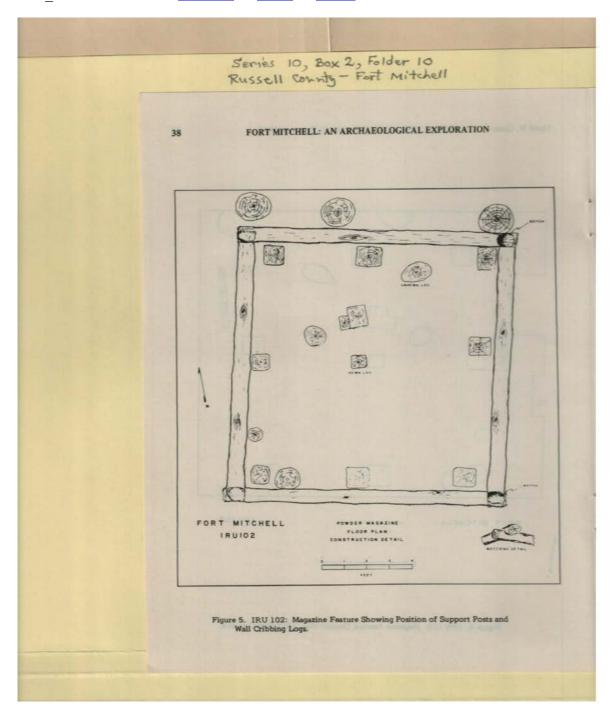
## **Types:**

drawing

### **Dates:**

Feb 01, 1974

## Frances Cabaniss Roberts Collection: Series 10, Box 2, Folder 10Chase, David W. "Fort Mitchell - Russell County"Image 46r10\_02-10-000-0076ContentsIndexAbout

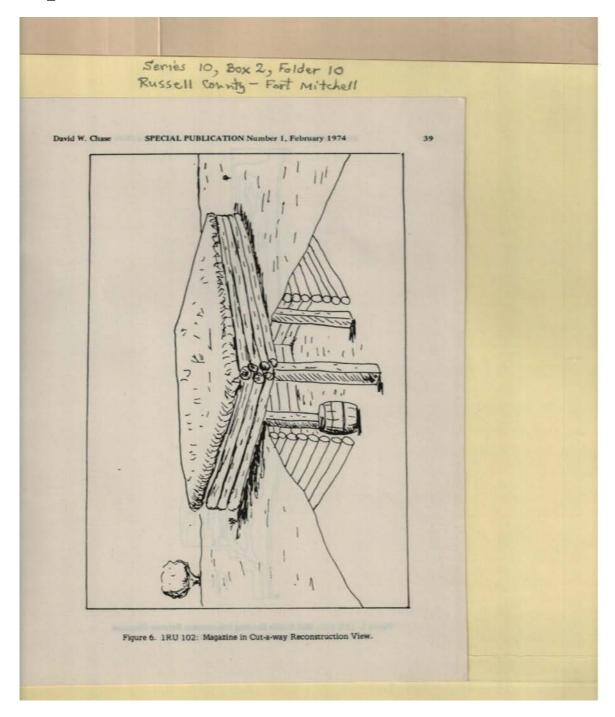


Names:

Logs Found

### **Types:**

## Frances Cabaniss Roberts Collection: Series 10, Box 2, Folder 10Chase, David W. "Fort Mitchell - Russell County"Image 47r1002-10-000-0077ContentsIndexAbout



### Names:

Chase, David W.

Types:

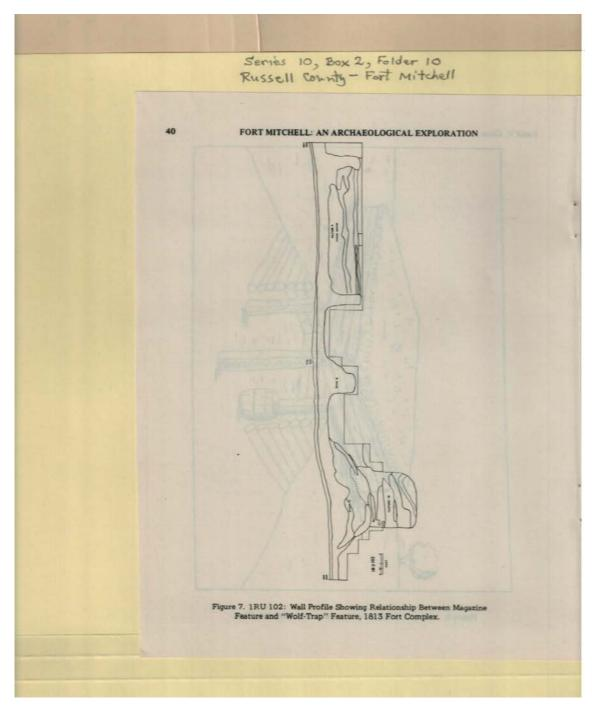
booklet

### **Dates:**

Feb 01, 1974

Reconstruction View

## Frances Cabaniss Roberts Collection: Series 10, Box 2, Folder 10Chase, David W. "Fort Mitchell - Russell County"Image 48r1002-10-000-0078ContentsIndexAbout

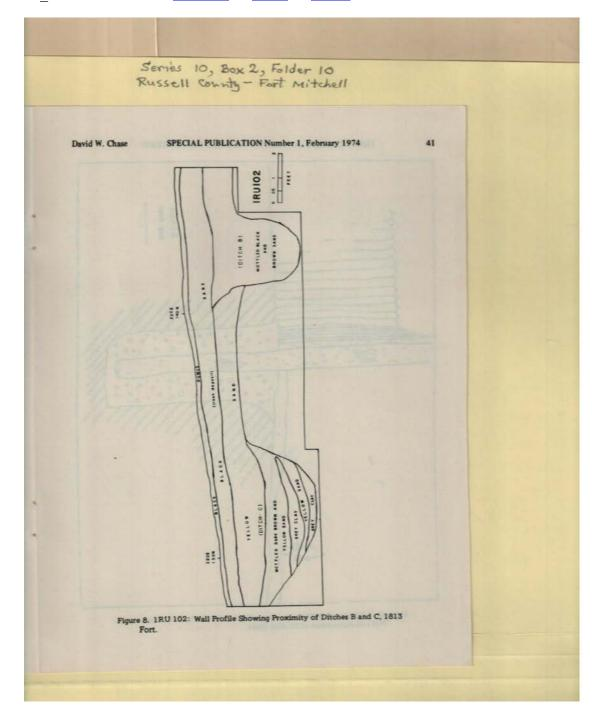


Names:

Wall Profile

## **Types:**

# Frances Cabaniss Roberts Collection: Series 10, Box 2, Folder 10Chase, David W. "Fort Mitchell - Russell County"Image 49r10\_02-10-000-0079ContentsIndexAbout



### Names:

Chase, David W.

Types:

booklet

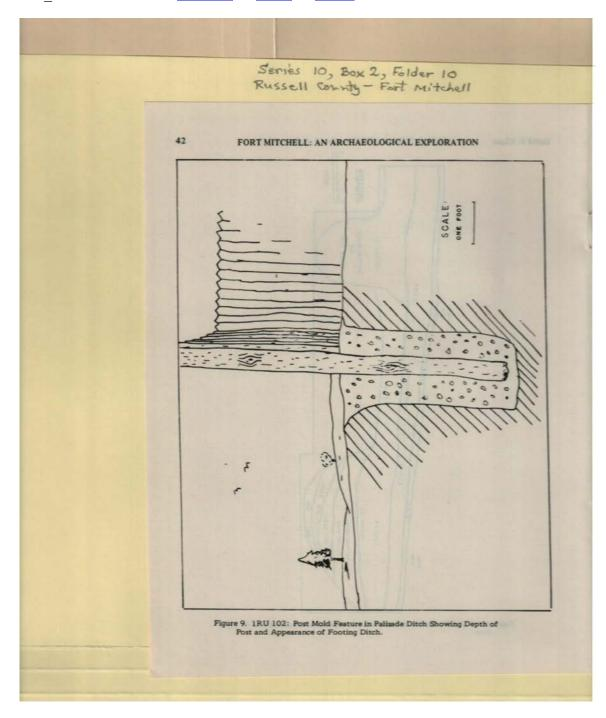
Wall Profile

drawing

### **Dates:**

Feb 01, 1974

## Frances Cabaniss Roberts Collection: Series 10, Box 2, Folder 10Chase, David W. "Fort Mitchell - Russell County"Image 50r1002-10-000-0080ContentsIndexAbout

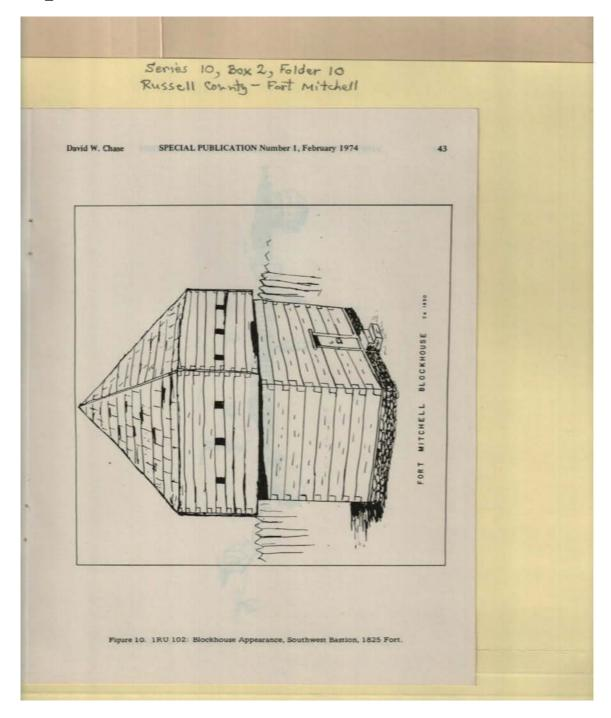


Names:

Post Mold

## Types:

## Frances Cabaniss Roberts Collection: Series 10, Box 2, Folder 10Chase, David W. "Fort Mitchell - Russell County"Image 51r1002-10-000-0081ContentsIndexAbout



### Names:

Blockhouse

**Types:** 

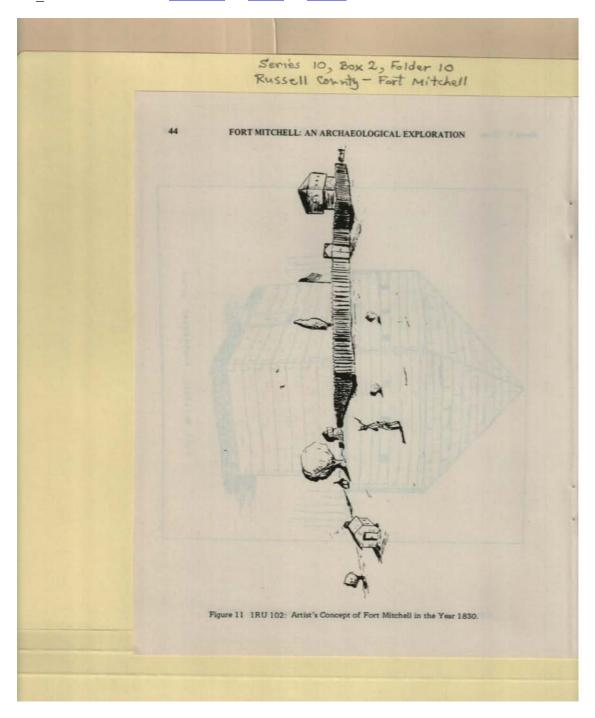
booklet

### **Dates:**

Feb 01, 1974

Chase, David W.

# Frances Cabaniss Roberts Collection: Series 10, Box 2, Folder 10Chase, David W. "Fort Mitchell - Russell County"Image 52r10\_02-10-000-0082ContentsIndexAbout

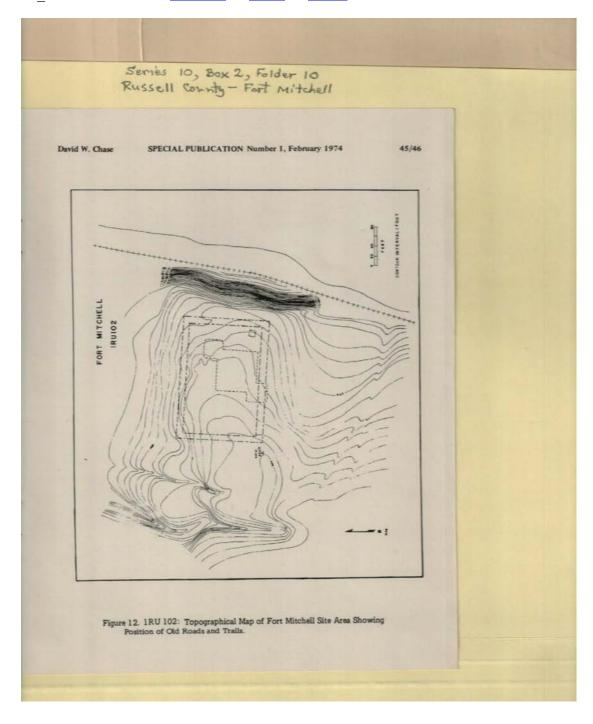


Names:

View of Fort Mitchell

**Types:** 

## Frances Cabaniss Roberts Collection: Series 10, Box 2, Folder 10Chase, David W. "Fort Mitchell - Russell County"Image 53r1002-10-000-0083ContentsIndexAbout



Names:

Chase, David W.

Торо Мар

**Types:** 


booklet

drawing

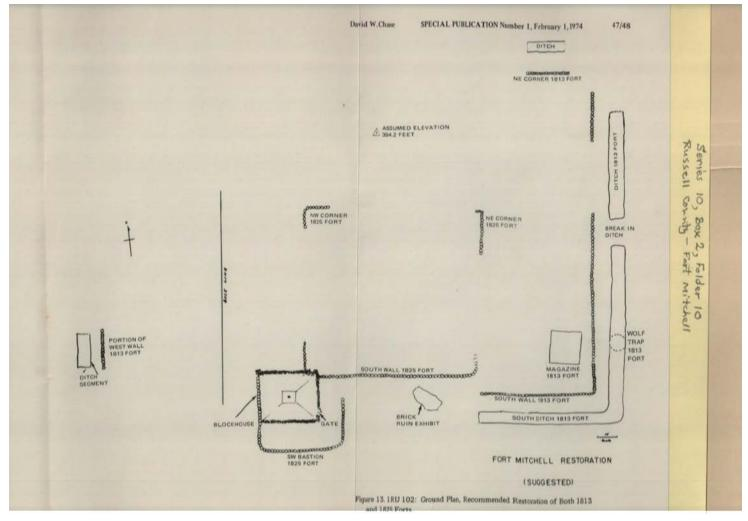
### **Dates:**

Feb 01, 1974

Frances Cabaniss Roberts Collection: Series 10, Box 2, Folder 10Chase, David W. "Fort Mitchell - Russell County"Image 54r10\_02-10-000-0084ContentsIndexAbout



Types: blank Frances Cabaniss Roberts Collection: Series 10, Box 2, Folder 10Chase, David W. "Fort Mitchell - Russell County"Image 55r10\_02-10-000-0085ContentsIndexAbout



#### Names:

Chase, David W.

## **Types:**

booklet


drawing

Restoration Suggested

### **Dates:**

Feb 01, 1974

# Frances Cabaniss Roberts Collection: Series 10, Box 2, Folder 10Chase, David W. "Fort Mitchell - Russell County"Image 56r10\_02-10-000-0086ContentsIndexAbout



### Names:

Chase, David W.

**Types:** 


booklet

Posts photograph

### **Dates:**

Feb 01, 1974

## Frances Cabaniss Roberts Collection: Series 10, Box 2, Folder 10Chase, David W. "Fort Mitchell - Russell County"Image 57r1002-10-000-0087ContentsIndexAbout




### Names:

Bastion, Southwest

## **Types:**

## Frances Cabaniss Roberts Collection: Series 10, Box 2, Folder 10Chase, David W. "Fort Mitchell - Russell County"Image 58r10\_02-10-000-0088ContentsIndexAbout



Names:

Bayonet Blade

Glass Flasks

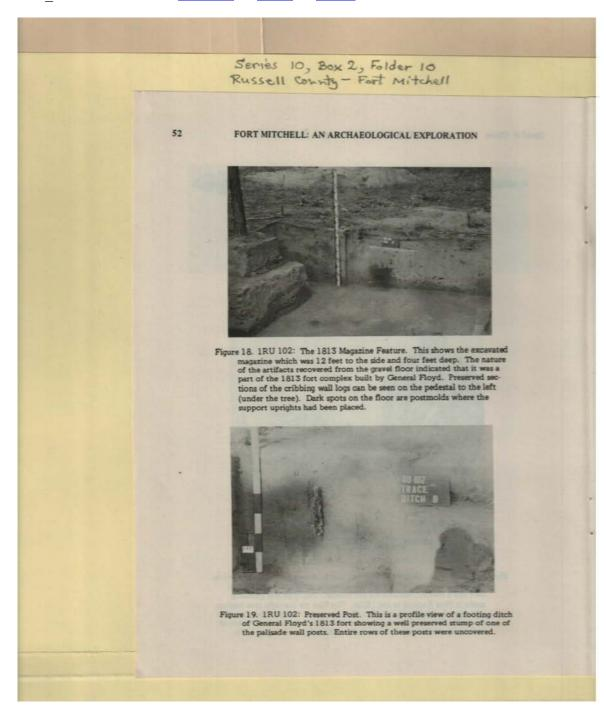
Types:

booklet

**Dates:** 

Feb 01, 1974


## Frances Cabaniss Roberts Collection: Series 10, Box 2, Folder 10Chase, David W. "Fort Mitchell - Russell County"Image 59r1002-10-000-0089ContentsIndexAbout



### Names:

Magazine in 1813 **Types:** photograph

# Frances Cabaniss Roberts Collection: Series 10, Box 2, Folder 10Chase, David W. "Fort Mitchell - Russell County"Image 60r10\_02-10-000-0090ContentsIndexAbout



### Names:

Chase, David W.

**Types:** 

booklet


photograph

Ditch

**Dates:** 

February, 1974

# Frances Cabaniss Roberts Collection: Series 10, Box 2, Folder 10Chase, David W. "Fort Mitchell - Russell County"Image 61r10\_02-10-000-0091ContentsIndexAbout




Names:

Bastion, Southwest

**Types:** 

## Frances Cabaniss Roberts Collection: Series 10, Box 2, Folder 10Chase, David W. "Fort Mitchell - Russell County"Image 62r10\_02-10-000-0092ContentsIndexAbout



### Names:

Chase, David W.

**Types:** 


booklet

### **Dates:**

February, 1974

Stockade Post

## Frances Cabaniss Roberts Collection: Series 10, Box 2, Folder 10Chase, David W. "Fort Mitchell - Russell County"Image 63r1002-10-000-0093ContentsIndexAbout

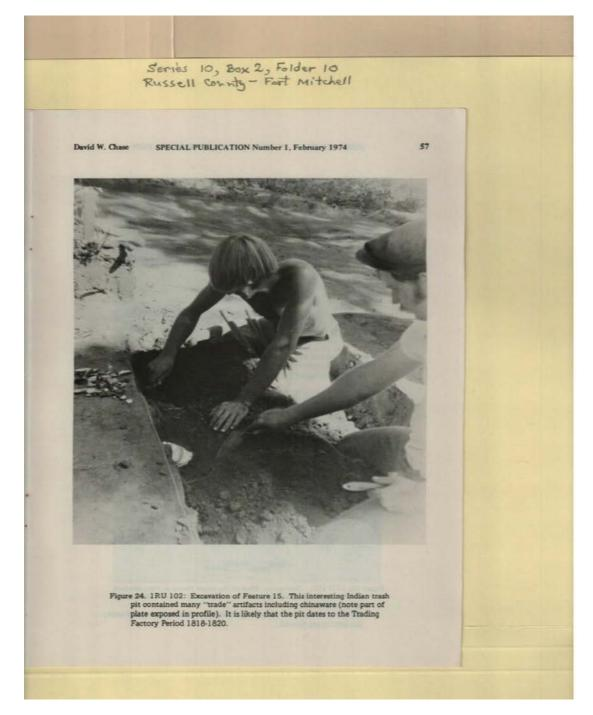


Names:

Buttons

## Types:

## Frances Cabaniss Roberts Collection: Series 10, Box 2, Folder 10Chase, David W. "Fort Mitchell - Russell County"Image 64r10\_02-10-000-0094ContentsIndexAbout



Names:

Chase, David W.

**Types:** 

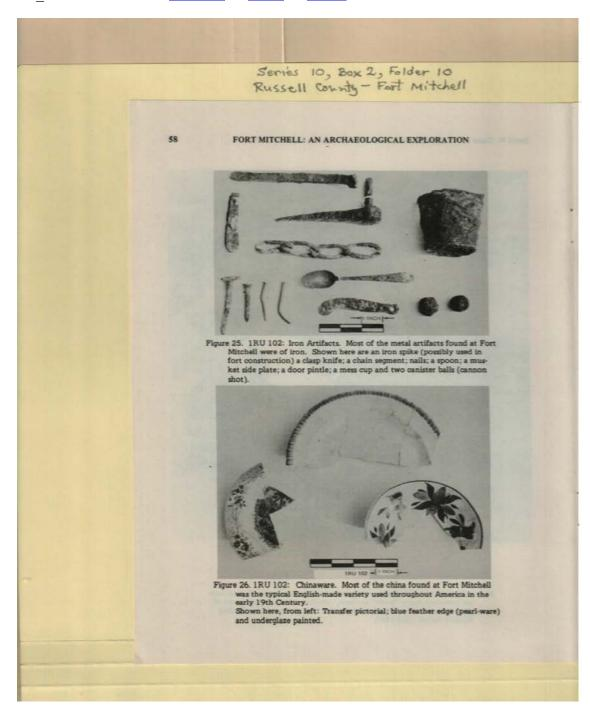
booklet

**Dates:** 

February, 1974

Excavation

## Frances Cabaniss Roberts Collection: Series 10, Box 2, Folder 10Chase, David W. "Fort Mitchell - Russell County"Image 65r1002-10-000-0095ContentsIndexAbout




### Names:

Artifacts

## Types:

## Frances Cabaniss Roberts Collection: Series 10, Box 2, Folder 10Chase, David W. "Fort Mitchell - Russell County"Image 66r1002-10-000-0096ContentsIndexAbout



### Names:

Artifacts


Types: booklet

**Dates:** 

February, 1974

Chase, David W.

## Frances Cabaniss Roberts Collection: Series 10, Box 2, Folder 10Chase, David W. "Fort Mitchell - Russell County"Image 67r10\_02-10-000-0097ContentsIndexAbout

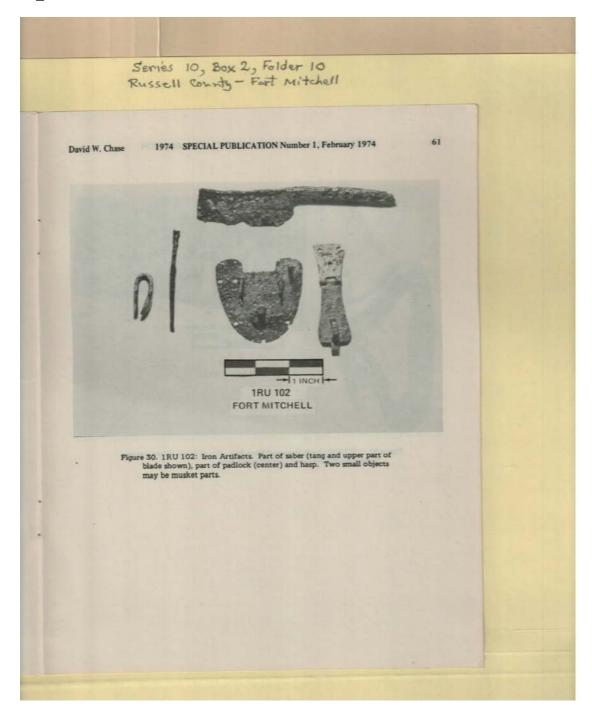


### Names:

Artifacts

## Types:

## Frances Cabaniss Roberts Collection: Series 10, Box 2, Folder 10Chase, David W. "Fort Mitchell - Russell County"Image 68r1002-10-000-0098ContentsIndexAbout



### Names:

Artifacts

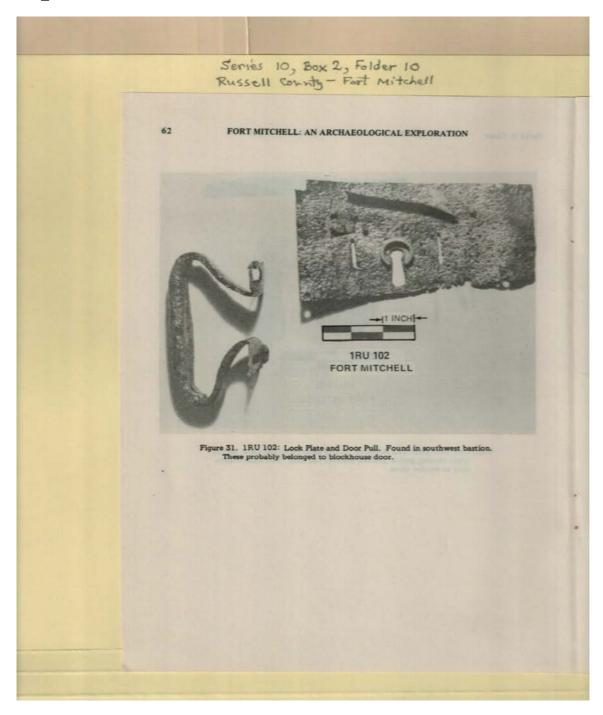
Types: booklet Chase, David W.

photograph

### **Dates:**

February, 1974

## Frances Cabaniss Roberts Collection: Series 10, Box 2, Folder 10Chase, David W. "Fort Mitchell - Russell County"Image 69r1002-10-000-0099ContentsIndexAbout

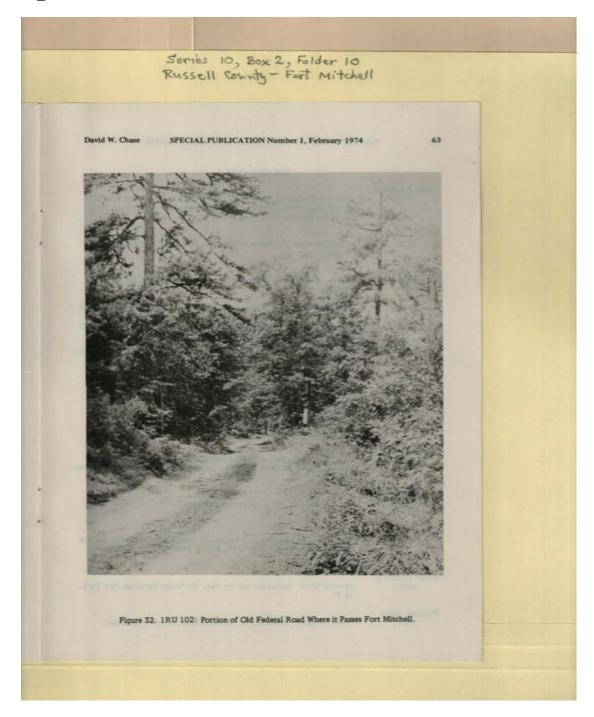


Names:

Artifacts

Types: booklet

# Frances Cabaniss Roberts Collection: Series 10, Box 2, Folder 10Chase, David W. "Fort Mitchell - Russell County"Image 70r10\_02-10-000-0100ContentsIndexAbout



### Names:

Chase, David W.

Types:

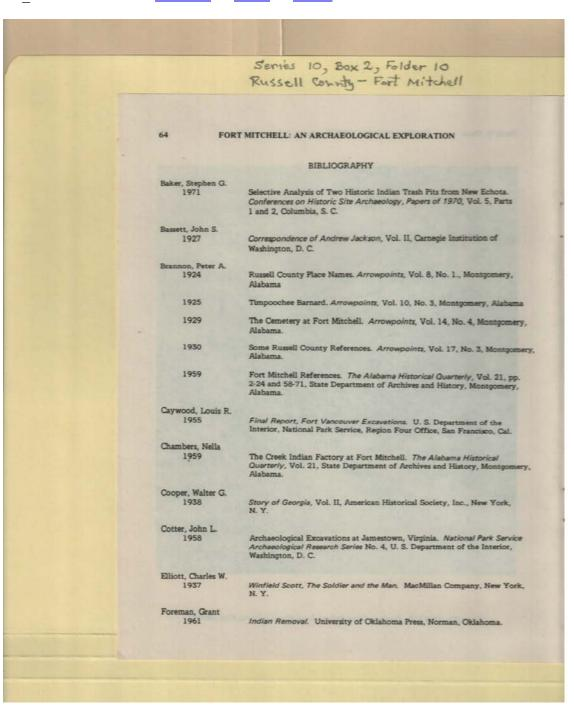
booklet

### **Dates:**

February, 1974

Old Federal Road

## Frances Cabaniss Roberts Collection: Series 10, Box 2, Folder 10Chase, David W. "Fort Mitchell - Russell County"Image 71r1002-10-000-0101ContentsIndexAbout



#### Names:

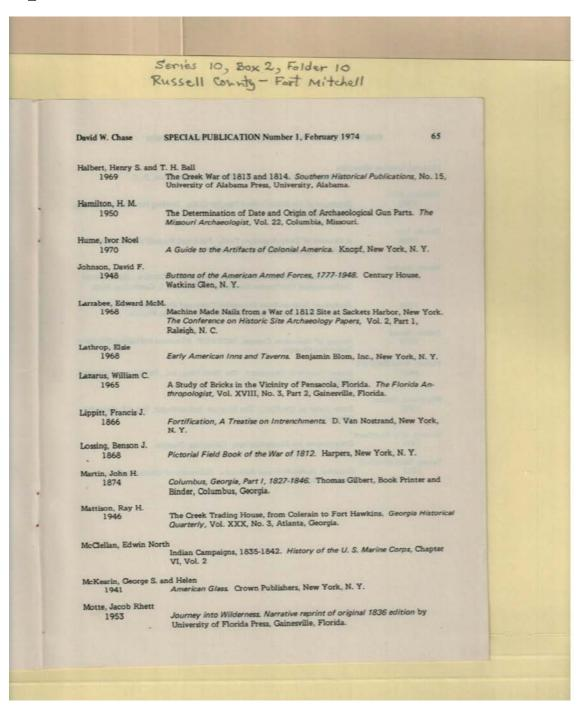
Baker, Stephen G. Barnard, Timpoochee (Indian Leader) Bassett, John S.

### **Types:**

booklet

Brannon, Peter A. Caywood, Louis R. Chambers, Nella Cooper, Walter G. Cotter, John L. Elliott, Charles W. Foreman, Grant Jackson, Andrew Scott, Winfield, General

## Frances Cabaniss Roberts Collection: Series 10, Box 2, Folder 10Chase, David W. "Fort Mitchell - Russell County"Image 72r1002-10-000-0102ContentsIndexAbout



#### Names:

Ball, T. H. Chase, David W. Gilbert, Thomas Halbert, Henry S. Hamilton, H. M.

### **Types:**

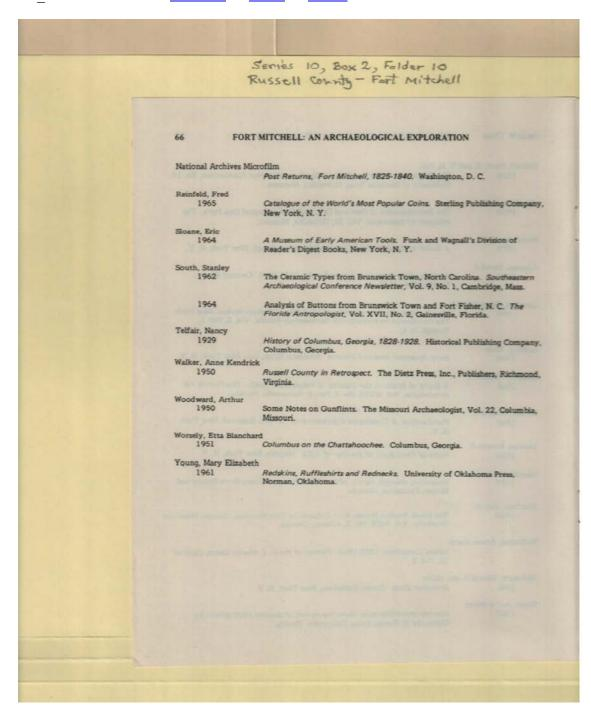
booklet

#### **Dates:**

February, 1974

Hume, Ivor Noel Johnson, David F. Larrabee, Edward M. Lathrop, Elsie Lazarus, William C. Lippit, Francis J. Lossing, Benson J. Martin, John H. Mattison, Ray H. McClellan, Edwin North McKearin, George S. McKearin, Helen Motte, Jacob Rhett

## Frances Cabaniss Roberts Collection: Series 10, Box 2, Folder 10Chase, David W. "Fort Mitchell - Russell County"Image 73r1002-10-000-0103ContentsIndexAbout



#### Names:

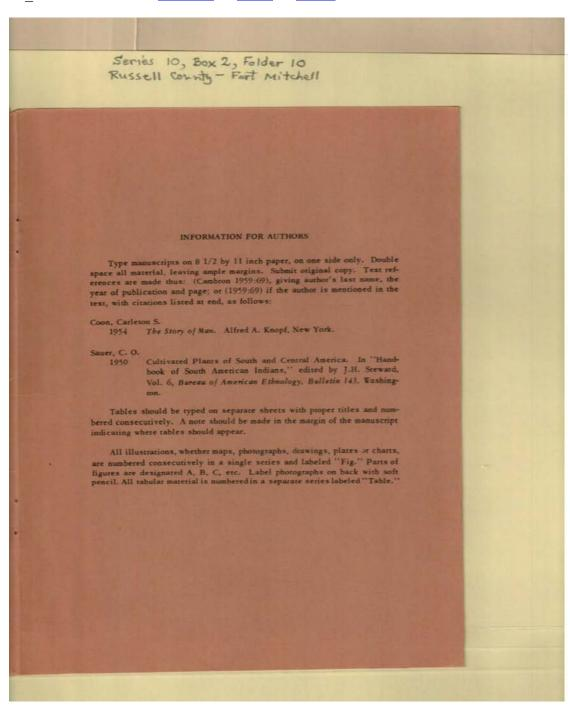
Reinfeld, Fred Sloane, Eric South, Stanley

#### **Types:**

booklet

Telfair, Nancy Walker, Anne Kendrick Woodward, Arthur Worsely, Etta Blanchard Young, Mary Elizabeth

## Frances Cabaniss Roberts Collection: Series 10, Box 2, Folder 10Chase, David W. "Fort Mitchell - Russell County"Image 74r1002-10-000-0104ContentsIndexAbout



### Names:

Coon, Carleton S.

Sauer, C. O.

Steward, J. H.

Types: booklet

## **Table of Contents**

Image 1 (r10 02-10-000-0031) **Image 2** (r10 02-10-000-0032) Image 3 (r10\_02-10-000-0033) **Image 4** (r10 02-10-000-0034) **Image 5** (r10\_02-10-000-0035) Image 6 (r10\_02-10-000-0036) **Image 7** (r10 02-10-000-0037) **Image 8** (r10 02-10-000-0038) **Image 9** (r10 02-10-000-0039) **Image 10** (r10\_02-10-000-0040) Image 11 (r10 02-10-000-0041) Image 12 (r10\_02-10-000-0042) Image 13 (r10\_02-10-000-0043) Image 14 (r10 02-10-000-0044) Image 15 (r10\_02-10-000-0045) **Image 16** (r10 02-10-000-0046) **Image 17** (r10\_02-10-000-0047) Image 18 (r10 02-10-000-0048) **Image 19** (r10 02-10-000-0049) Image 20 (r10 02-10-000-0050)

Image 21 (r10 02-10-000-0051) Image 22 (r10 02-10-000-0052) Image 23 (r10 02-10-000-0053) Image 24 (r10 02-10-000-0054) Image 25 (r10\_02-10-000-0055) Image 26 (r10\_02-10-000-0056) Image 27 (r10 02-10-000-0057) Image 28 (r10 02-10-000-0058) Image 29 (r10 02-10-000-0059) Image 30 (r10 02-10-000-0060) Image 31 (r10 02-10-000-0061) Image 32 (r10\_02-10-000-0062) Image 33 (r10\_02-10-000-0063) Image 34 (r10 02-10-000-0064) Image 35 (r10\_02-10-000-0065) Image 36 (r10 02-10-000-0066) Image 37 (r10\_02-10-000-0067) Image 38 (r10 02-10-000-0068) Image 39 (r10 02-10-000-0069) Image 40 (r10 02-10-000-0070)

Image 41 (r10 02-10-000-0071) Image 42 (r10 02-10-000-0072) Image 43 (r10\_02-10-000-0073) Image 44 (r10 02-10-000-0074) Image 45 (r10 02-10-000-0075) Image 46 (r10\_02-10-000-0076) Image 47 (r10 02-10-000-0077) Image 48 (r10 02-10-000-0078) Image 49 (r10 02-10-000-0079) Image 50 (r10 02-10-000-0080) Image 51 (r10\_02-10-000-0081) Image 52 (r10\_02-10-000-0082) Image 53 (r10 02-10-000-0083) Image 54 (r10 02-10-000-0084) Image 55 (r10\_02-10-000-0085) Image 56 (r10 02-10-000-0086) Image 57 (r10\_02-10-000-0087) Image 58 (r10 02-10-000-0088) Image 59 (r10 02-10-000-0089) Image 60 (r10 02-10-000-0090) **Image 61** (r10 02-10-000-0091) Image 62 (r10 02-10-000-0092) Image 63 (r10\_02-10-000-0093) Image 64 (r10 02-10-000-0094) Image 65 (r10\_02-10-000-0095) Image 66 (r10\_02-10-000-0096) Image 67 (r10 02-10-000-0097) Image 68 (r10 02-10-000-0098) Image 69 (r10 02-10-000-0099) Image 70 (r10 02-10-000-0100) Image 71 (r10 02-10-000-0101) **Image 72** (r10\_02-10-000-0102) Image 73 (r10\_02-10-000-0103) Image 74 (r10 02-10-000-0104) **Table of Contents Name & Place Index About the Collection** 

## Name & Place Index

Alabama Archaeological Society 1 Alabama 9 Alexander, 10 Artifacts 32, 33, 35, 36, 65, 66, 67, 68, 69 Backus, Captain 16 Baker, Stephen G. 71 Ball, T. H. 24, 72 Barefield, David 7 Barnard, Timpoochee (Indian Leader) 10, 14, 71 Bassett, John S. 71 Bassett, 12 Bastion, Southwest 57, 61 Bayonet Blade 58 Beals, Dr. 38 Beals, Harold, Dr. 18 Beals, Harold 7 Bellamy, Richard Henry, Captain 10 Best, Glenn 7 Blockhouse 51 Boswell, Tom 7 Brannon, Peter A., Dr. <u>12</u>, <u>40</u> Brannon, Peter A. <u>17</u>, <u>71</u> Brannon, 13, 15, 20, 22, 37 Burnside, Thomas <u>10</u>, <u>14</u> Buttons 63 Camp, Joseph, Major 14 Campbell, Roger 7 Cantey, James, General 10 Cantey, Martha 10 Cantey, 37 Caywood, Louis R. 71 Chambers, Nella 12, 71 Chambers, 13 Chase, David W. 1, 3, 10, 12, 18, 22, 24, 30, 32, 34, 36, <u>38, 40, 42, 43, 47, 49, 51, 53, 55, 56, 60, 62, 64, 66,</u> <u>68, 70, 72</u> Chase, Phylliis, L, Mrs. 8 Clayton, Margaret, Sr., Mrs. 7 Contents 4 Cooksey, Gordon 7 Coon, Carleton S. 74 Cooper, Walter G. 23, 71 Corley, Becky 7 Cotter, John L. 71 Crawford, George E. 14 Crawford, George 10 Crowell, Colonel 14 Crowell, Henry 11, 13 Crowell, John, Colonel 13 Crowell, John 10, 11 Crowell, Thomas <u>11</u>, <u>13</u>, <u>37</u>, <u>40</u> de Lafayette, Marquis 13

DeJarnette, David L. 2 Ditch 60 Donahoe, Major 13 Donahoe, 14, 38 Donohoe, Captain 23 Elliott, Charles W. 71 Elliott, 16 Excavation 64 Exposed Ruin 43 Fannin, A. B., General 22 Fannin, General 13 Features & Ruins 25, 26, 27, 28, 29, 30, 31 Floyd, General 34, 60 Floyd, John, General 12 Floyd, <u>11</u>, <u>13</u>, <u>14</u>, <u>18</u>, <u>20</u>, <u>22</u>, <u>23</u>, <u>24</u>, <u>38</u>, <u>39</u>, <u>40</u> Ford, Leslie 7 Foreman, Grant 71 Fort Madison, 24 Fort Mitchell' 1, 3 Fort Mitchell, 1813 & 1825 Forts 42 Fort Mitchell, AL 10 Franklin, Harry 7 Gay, Marjorie, Mrs. 2 Gay, Robert W. 2 Gilbert, Thomas 72 Glass Flasks 58 Goslin, William E., Dr. 2 Green, Roy, Mr. & Mrs. 7 Griffith, Alan 7 Ground Plan 44, 45 Halbert, Henry S. 24, 72 Hamilton, H. M. 72 Harper, John 15 Harris, E. M. 2 Henderson, Archibald, Colonel 16 Henson, B. Bart 2 Hinton, Ronnie 7 Honaker, Kathy 7 Howard, Milo B. 2 Hughes, Daniel 13, 40 Hume, Ivor Noel 72 Hume, Ivor 34 Huscher, Harold 7 Illustrations and Photographs 5, 6 Irwin, Captain 22 Jackson, Andrew, General 23 Jackson, Andrew 71 Jackson, General 12 Jackson, Terry 7 Jenkins, Marcy, Mrs. 7 Jenkins, Ned 7 Jenkins, 19, 23

Jesup, General 13, 16, 18, 32 Johnson, Cecelia, Miss 7 Johnson, David F. <u>34</u>, <u>72</u> Key, Francis Scott 14 King, Howard 2 Lafayette, 14, 20 Larner, Richard 17 Larrabee, Edward M. 72 Lathrop, Elsie 72 Lathrop, <u>37</u> Lavasseur, 14 Lazarus, William C. 72 Lazarus, 32 Lindsey, E. M., Dr. 2 Lippit, Francis J. 72 Lippitt, Francis 21 Lippitt, 23, 39 Logs Found 46 Long, A.G., Jr., Dr. 2 Lossing, Benson J. 23, 72 Lowd, Captain 15 MacIntosh, Captain 15 Magazine in 1813 <u>59</u> Martin, John H. 72 Martin, 14 Mattison, Ray H. 72 McCary, James H. 2 McClellan, Edwin North 72 McGowan, Drucilla, Mrs. 2 McKearin, George S. 72 McKearin, George 20, 27 McKearin, Helen 20, 27, 72 Mitchell, David Brydie 12 Molnar, Suzanne 7 Moore, Charles E. 2 Moore, Charlie 7 Motte, J. R. 39 Motte, Jacob Rhett <u>13</u>, <u>20</u>, <u>72</u> Moundville, AL 1, 3 Newsome, Lt. <u>18</u>, <u>32</u> Nielsen, Jerry J. 2 Nielsen, Judith, Mrs. 2 Old Federal Road 70 Owen, Hardeman 14 Patterson, Albert 8 Pendleton, William 2 Post Mold 50 Posts 56 Randall, Alice 7 Randall, Diane 7

Reconstruction of Fort Mitchell 38 Reconstruction View 47 Reinfeld, Fred 73 Restoration Suggested 55 Roads and Trails 37 Rogers, Joe 7 Rogers, Tom 7 Ryan, Truman 2 Sauer, C. O. 74 Scarritt, Valerie, Mrs. 2 Schaefer, Rodger L. 2 Schnell, Frank 7 Scott, Winfield, General 16, 71 Searcy, Margaret, Mrss. 2 Sloane, Eric 73 Smith, Virginia, Mrs. 7 South, Stanley 73 Stebbins, Thomas 20 Steele, Captain 22 Steward, J. H. 74 Stewart, Eugene 2 Stockade Post 62 Stowe, N. Read 2 Taylor, Elbert 7, 17 Teasley, Luke 7 Telfair, Nancy 73 Telfair, 14 Thomas, J. M., Captain 22 Topo Map 53 Trouse, Albert, Dr. 2 Tyler, Jack 7 View of Fort Mitchell 52 Walker, Anne Kendrick 12, 73 Walker, 13, 14, 18 Wall Profile <u>48</u>, <u>49</u> Wandrei, Janet 7 Webb, Joe 2 Weber, Tina 7 Wells, Michael 2 Wesley, William H. 2 Wheat, Robert D. 2 Wimberly, Christine, Mrs. 2 Wimberly, Steve B. 2 Wingo, Tom 7 Woodward, Arthur 73 Woolfolk, Sowell, General 14 Worsely, Etta Blanchard 73 Wright, Amos J., Jr. 2 Young, Mary Elizabeth 73

## **Frances Cabaniss Roberts Collection**

**Preferred Citation:** Frances Cabaniss Roberts Collection, Archives and Special Collections, M. Louis Salmon Library, University of Alabama in Huntsville, Huntsville, AL.

**Collection Scope and Content:** The Collection of 114 Linear ft. includes a total of 156 Archival Boxes. The Frances Cabaniss Roberts collection covers the historical records of the Cabaniss Roberts family. This collection contains extensive correspondence records of the Cabaniss Roberts family circa 1830 to 1930.

## Archives/Special Collections Access Restrictions: None

**Conditions Governing Use:** This material may be protected under U. S. Copyright Law (Title 17, U.S. Code) which governs the making of photocopies or reproductions of copyrighted materials. You may use the digitized material for private study, scholarship, or research. Though the University of Alabama in Huntsville Archives and Special Collections has physical ownership of the material in its collections, in some cases we may not own the copyright to the material. It is the patron's obligation to determine and satisfy copyright restrictions when publishing or otherwise distributing materials found in our collections.

Provenance: Gift of Johanna Shields on October 28, 2006.



The UAH Archives and Special Collections M. Louis Salmon Library