Image 1 r07_02-03-000-0136 Contents Index About

F3) Jackson County
D1: 2: 1 MAP AND AERIAL PHOTOGRAPH IDENTIFICATION
Fitte: "alabama, theel"
DESCRIPTION: Date- Ed of April 1892 Publisher, Lithographer Surveyor, Geographer (circle)- U.S. Healerical Jurier, Hographer Size- 2011 1/6/11 Items on Legend 2
Scale- 1"= 2 mi Area Covered- East Wadijon and West Jackson Charles
Condition- Good
Detailed 1892 topography of the area.
alchana flate Dept of archives and History Wass and Manuscript Rosen, 2 nd floor and The TWA, Maps and flowing Devision

Names:

Alabama- Scottsboro Sheet Gannett, Henry

Places:

Madison & Jackson Co., AL

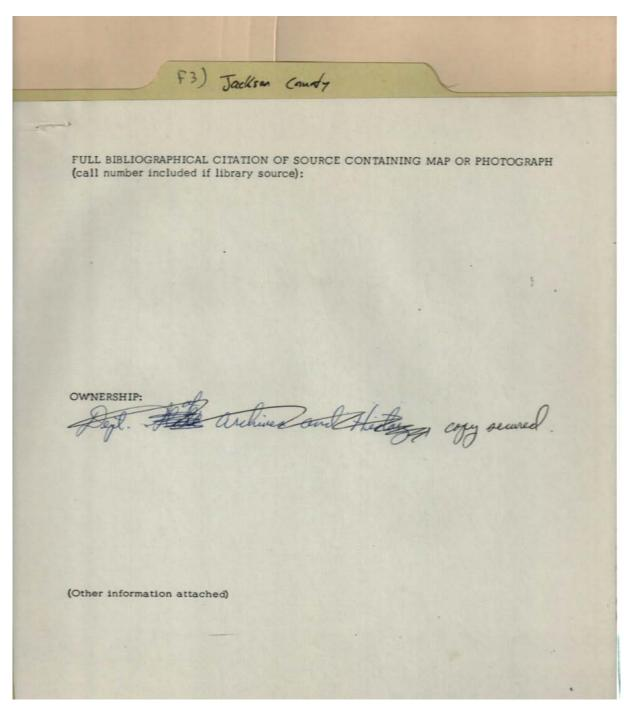
Types:

report

Dates:

Apr 1892

Image 2 r07_02-03-000-0137 <u>Contents Index About</u>

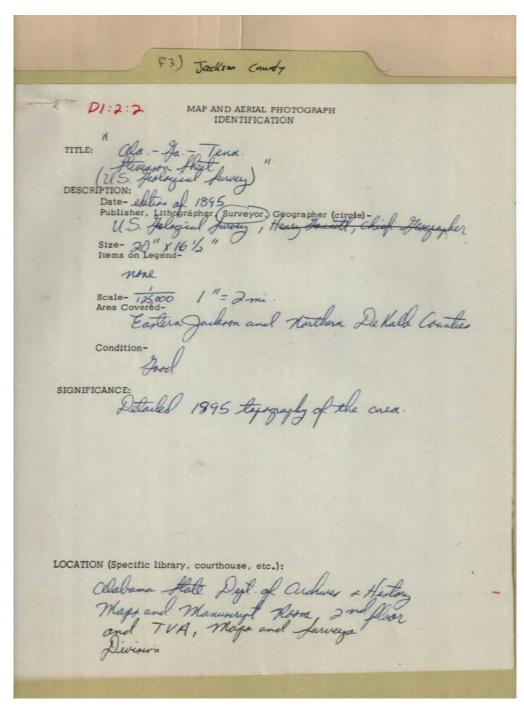


Names:

Bibliographical Citation

Types:

Image 3 r07_02-03-000-0138 <u>Contents Index About</u>



Names:

Gannett, Henry

Stevenson Sheet

Places:

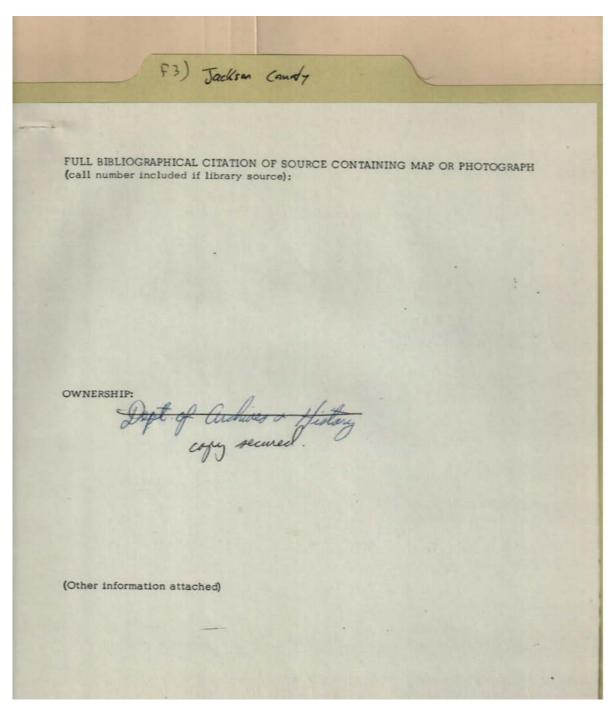
Jackson & DeKalb Co, AL

Types:

report

Dates:

Image 4 r07_02-03-000-0139 <u>Contents</u> <u>Index</u> <u>About</u>



Names:

Bibliographical Citation

Types:

Frances Cabaniss Roberts Collection: Series 7, Box 2, Folder 3 Jackson County Historical Site SurveyImage 5r07_02-03-000-0140Context

Contents <u>Index</u> **About**

F3) Jackson County
MAP AND AERIAL PHOTOGRAPH IDENTIFICATION
TITLE: "Jackson County to be used with 1920 maps.
DESCRIPTION:
Date- 1909 Publisher, Lithographer Surveyor, Geographer (circle)- Yearnans for Bureau of Census
size-10/2" × 16" Items on Legend- " I have attempted to give location, name, and number of vieweth without giving much attention to insights boundaries."
Area Covered-
Jackers County.
Condition- fair
SIGNIFICANCE: hand-drawn shelih of the county's census precinity and include location of
towns and a few landmarks (Hunt's stare, etc.)
- mane, see
LOCATION (Specific library, courthouse, etc.): Cartogaghie División
Hatismal archives
copy secured.
AND DESCRIPTION OF THE PERSON

Names:

Jackson County

Yeomans,

Places:

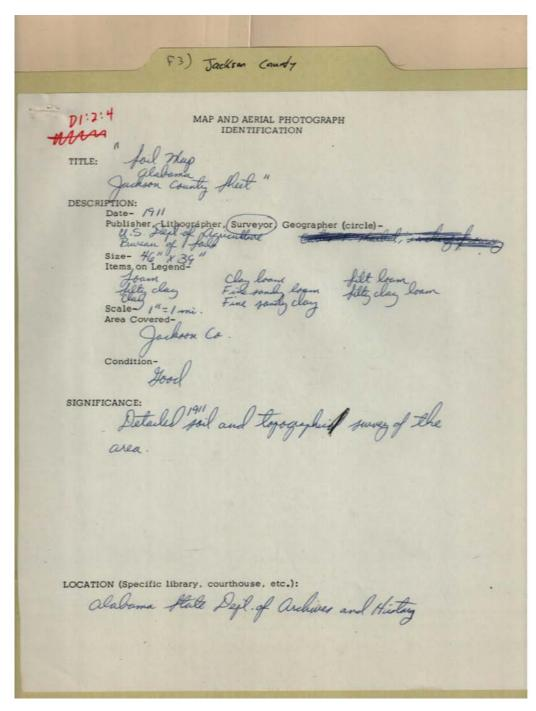
Jackson County, AL

Types:

report

Dates:

Image 6 r07_02-03-000-0141 <u>Contents</u> <u>Index</u> <u>About</u>



Names:

Soil Map Jackson County, AL

Places:

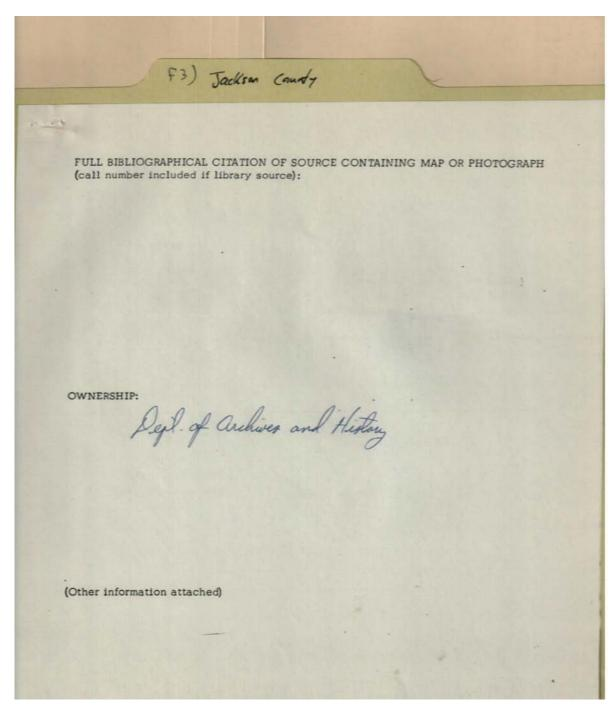
Jackson County, AL

Types:

report

Dates:

Image 7 r07_02-03-000-0142 <u>Contents</u> <u>Index</u> <u>About</u>

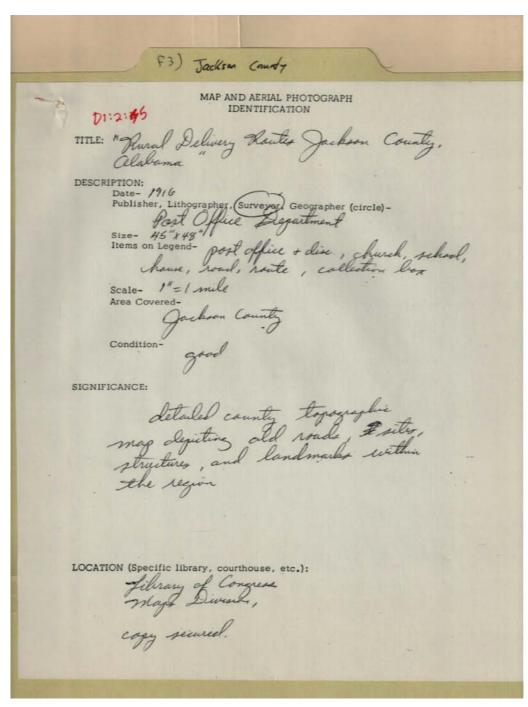


Names:

Bibliographical Citation

Types:

Image 8 r07_02-03-000-0143 <u>Contents</u> <u>Index</u> <u>About</u>



Names:

Rural Delivery Routes

Places:

Jackson County, AL

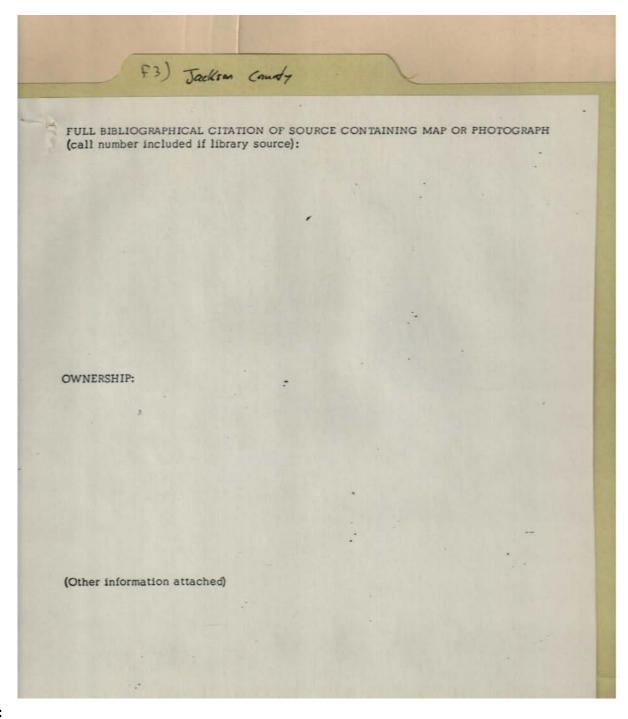
Types:

report

Dates:

Frances Cabaniss Roberts Collection: Series 7, Box 2, Folder 3

Jackson County Historical Site Survey
Image 9 r07_02-03-000-0144 <u>Contents</u> <u>Index</u> <u>About</u>



Names:

Bibliographical Citation

Types:

Frances Cabaniss Roberts Collection: Series 7, Box 2, Folder 3 **Jackson County Historical Site Survey** Image 10 r07_02-03-000-0145 <u>Con</u>

Contents <u>Index</u> **About**

F3) Jackson County
MAP AND AERIAL PHOTOGRAPH IDENTIFICATION TITLE: "Dry Creek and Problemy Creek Jackson Co., ala, to accompany a Problem Report DESCRIPTION: Date- 1419 Publisher, Lithographer (Surveyor) Geographer (circle)- Jeney A. Jones, U.S. Degl. of agreement, Bureau of Public Size- 18" 19" Items on Legend- waterhed lines, edge of wit area, roads Scale- 1"= 1 mile Area Covered- large return of Jackson County, Jackson Wille east to Belleforte, Tupelo Joseph Tearly. Condition- good SIGNIFICANCE: deputs the areas roads including those
in Scotlabara and other towns
Carlographic Division Kational Archives
copy secured

Names:

Jones, Lewis A.

Roseberry Creek

Places:

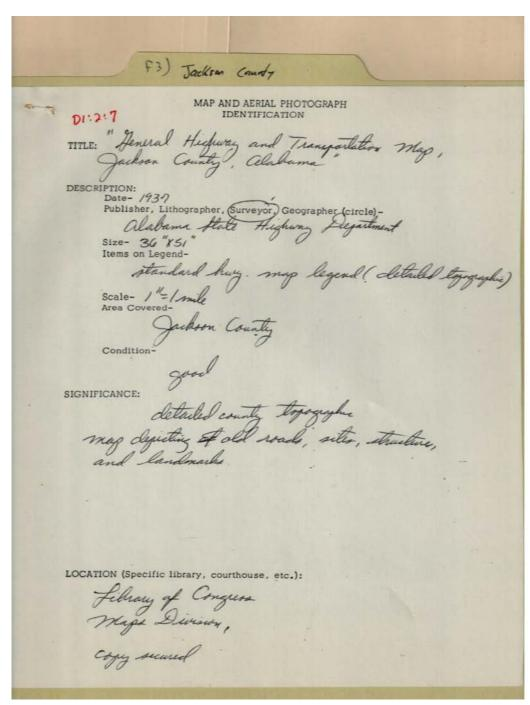
Jackson County, AL

Types:

report

Dates:

Image 11 r07_02-03-000-0146 Contents Index About



Names:

Highway Map

Places:

Jackson County, AL

Types:

report

Dates:

Frances Cabaniss Roberts Collection: Series 7, Box 2, Folder 3 **Jackson County Historical Site Survey** Image 12 r07_02-03-000-0146a <u>Co</u>

Contents <u>Index</u> **About**

f3) Limestone Causty				
THE RESERVE OF THE PARTY OF THE				
DI:2:8 MAP AND AERIAL PHOTOGRAPH				
TITLE: Traffic Flow Map Jackson County alabama"				
DESCRIPTION: Fine: 26 "X18" Prepare: Alabama State Highway Department Date: 1938 Items on Legend- Standard				
Scale- I"= 2 miles Area Covered-				
Jackson County Condition- Fair, Lorn in several folds				
SIGNIFICANCE: Useful for the lecation of printine roads, old limbings and structures, and historic sites, where Located, (Specific Library, Courthouse, etc.): Heritage Room of Huntsville Public Februry Full Bibliographical citation of source containing map or photograph				
(call number included if library source):				
Hustwelle Public Fibrary				
(Other information attached)				

Names:

Traffic Flow Jackson County, AL

Places:

Jackson County, AL

Types:

report

Dates:

Frances Cabaniss Roberts Collection: Series 7, Box 2, Folder 3

Jackson County Historical Site Survey
Contents Index About

Table of Contents

<u>Image 1</u> (r07_02-03-000-0136)	<u>Image 5</u> (r07_02-03-000-0140)	<u>Image 9</u> (r07_02-03-000-0144)	Table of Contents
Image 2 (r07_02-03-000-0137)	<u>Image 6</u> (r07_02-03-000-0141)	Image 10 (r07_02-03-000-0145)	Name & Place Index
<u>Image 3</u> (r07_02-03-000-0138)	<u>Image 7</u> (r07_02-03-000-0142)	<u>Image 11</u> (r07_02-03-000-0146)	About the Collection
Image 4 (r07 02-03-000-0139)	Image 8 (r07 02-03-000-0143)	Image 12 (r07 02-03-000-0146a)	

Contents Index About

Name & Place Index

Alabama- Scottsboro Sheet 1 Bibliographical Citation 2, 4, 7, 9 Gannett, Henry 1, 3 Highway Map 11 Jackson & DeKalb Co, AL 3 Jackson County, AL 5, 6, 8, 10, 11, 12 Jackson County 5 Jones, Lewis A. 10 Madison & Jackson Co., AL <u>1</u>
Roseberry Creek <u>10</u>
Rural Delivery Routes <u>8</u>
Soil Map Jackson County, AL <u>6</u>
Stevenson Sheet <u>3</u>
Traffic Flow Jackson County, AL <u>12</u>
Yeomans, <u>5</u>

Frances Cabaniss Roberts Collection

Preferred Citation: Frances Cabaniss Roberts Collection, Archives and Special Collections, M. Louis Salmon Library, University of Alabama in Huntsville, Huntsville, AL.

Collection Scope and Content: The Collection of 114 Linear ft. includes a total of 156 Archival Boxes. The Frances Cabaniss Roberts collection covers the historical records of the Cabaniss Roberts family. This collection contains extensive correspondence records of the Cabaniss Roberts family circa 1830 to 1930.

Archives/Special Collections Access Restrictions: None

Conditions Governing Use: This material may be protected under U. S. Copyright Law (Title 17, U.S. Code) which governs the making of photocopies or reproductions of copyrighted materials. You may use the digitized material for private study, scholarship, or research. Though the University of Alabama in Huntsville Archives and Special Collections has physical ownership of the material in its collections, in some cases we may not own the copyright to the material. It is the patron's obligation to determine and satisfy copyright restrictions when publishing or otherwise distributing materials found in our collections.

Provenance: Gift of Johanna Shields on October 28, 2006.



The UAH Archives and Special Collections M. Louis Salmon Library