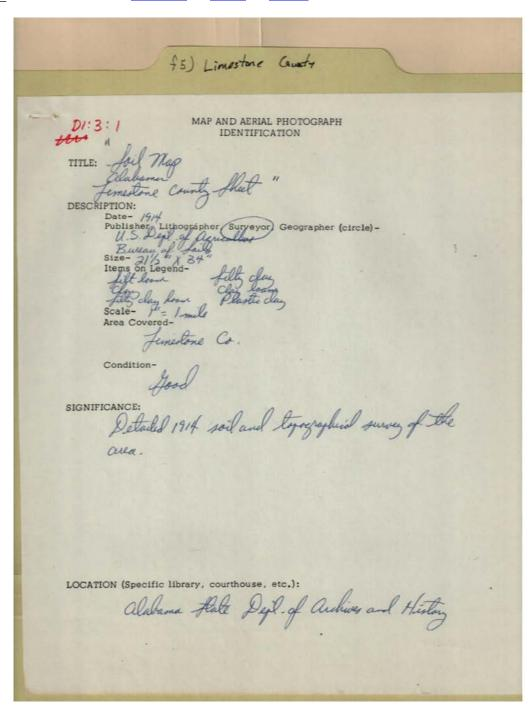
Image 1 r07 02-05-000-0184 Contents Index About



Names:

Limestone County
Maps &

Photographs

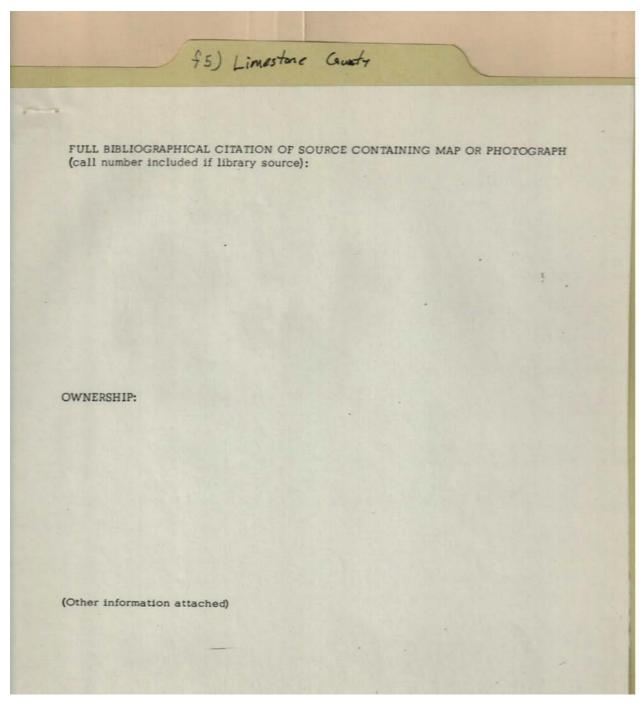
Soil Map of Limestone County, AL

Types:

report

Dates:

Limestone County Historical Site Survey
Image 2 r07_02-05-000-0185 <u>Contents</u> <u>Index</u> <u>About</u>



Names:

Bibliographical Citation

Types:

form

Frances Cabaniss Roberts Collection: Series 7, Box 2, Folder 5 Limestone County Historical Site Survey Image 3 r07_02-05-000-0186 Content

Contents <u>Index</u> **About**

75) Limestone Causty
D1:3:1 MAP AND AERIAL PHOTOGRAPH
TITLE: Traffie Flow Wap Finestone County
DESCRIPTION: Programme: Alabama State Highway Department Date: 1437 Items on Legend- Standard
Scale- 1" = 2 miles Area Covered- Finestone County
SIGNIFICANCE: Useful for the location of primitive roads, old biuldings and shutters, and historic states,
olf building and shutters, and historic to site, ste. Where Located, (Specific Library, Courthouse, etc.): Heritage Roam of Huntsville Public Filiary Full Bibliographical citation of source containing map or photograph (call number included if library source):
OWNERSHIP: Huntsville Public Library
(Other information attached)

Names:

Traffic Flow in Limestone County, AL

Places:

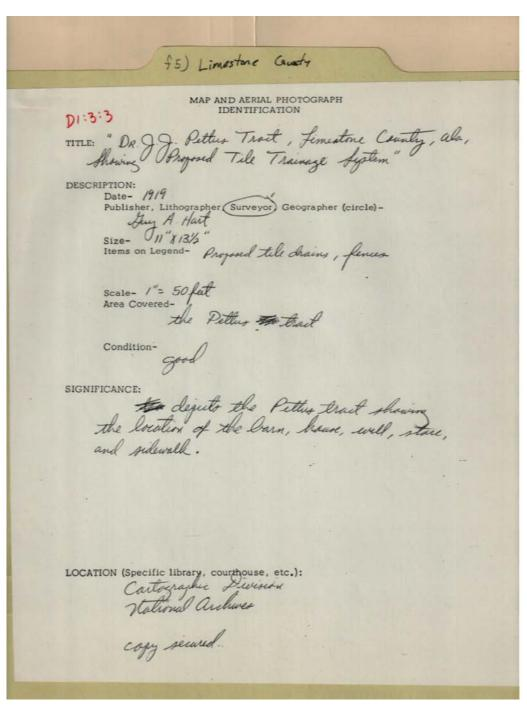
Huntsville, AL

Types:

report

Dates:

Image 4 r07_02-05-000-0187 <u>Contents</u> <u>Index</u> <u>About</u>



Names:

Dr. J. J. Pettus Tract

Hart, Guy A.

Pettus, J. J., Dr.

Places:

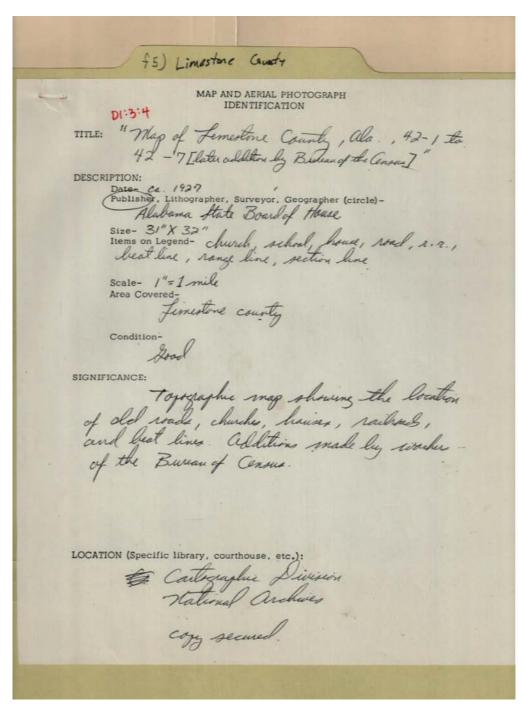
Limestone County, AL

Types:

report

Dates:

Image 5 r07_02-05-000-0188 <u>Contents</u> <u>Index</u> <u>About</u>



Names:

Map of Limestone County, AL

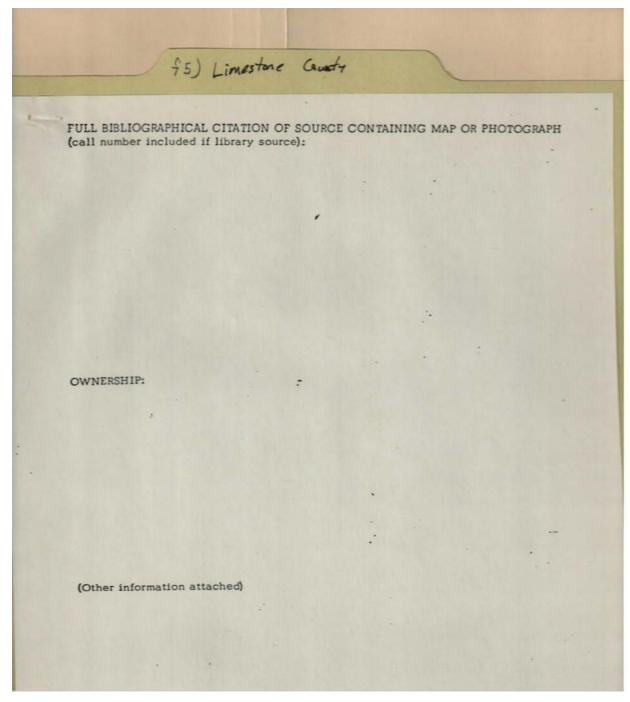
Types:

report

Dates:

Frances Cabaniss Roberts Collection: Series 7, Box 2, Folder 5 Limestone County Historical Site Survey Image 6 r07_02-05-000-0189 Content

Contents <u>Index</u> **About**



Names:

Bibliographical Citation

Types:

form

Frances Cabaniss Roberts Collection: Series 7, Box 2, Folder 5 Limestone County Historical Site Survey Image 7 r07_02-05-000-0190 Content

Contents <u>Index</u> **About**

75) Limestone Causty
MAP AND AERIAL PHOTOGRAPH IDENTIFICATION
TITLE: "General Highway and Transportation Map, Finestone County, alabama"
DESCRIPTION: Date- 1937 Publisher, Lithographer, Surveyor, Geographer (circle)-
alabama State Highway Legartment Size- 36 1/2 Y 38" Items on Legend- standard huy map legends (Detailed topographic).
Scale- 1"=1 mile Area Covered- Linestone County
Condition-
detailed county topographic map deputing old sites, structures, roads, and landmorks
LOCATION (Specific library, courthouse, etc.): febrary of Congress Megle Division
copy seurel

Names:

Highway Map Limestone County, AL

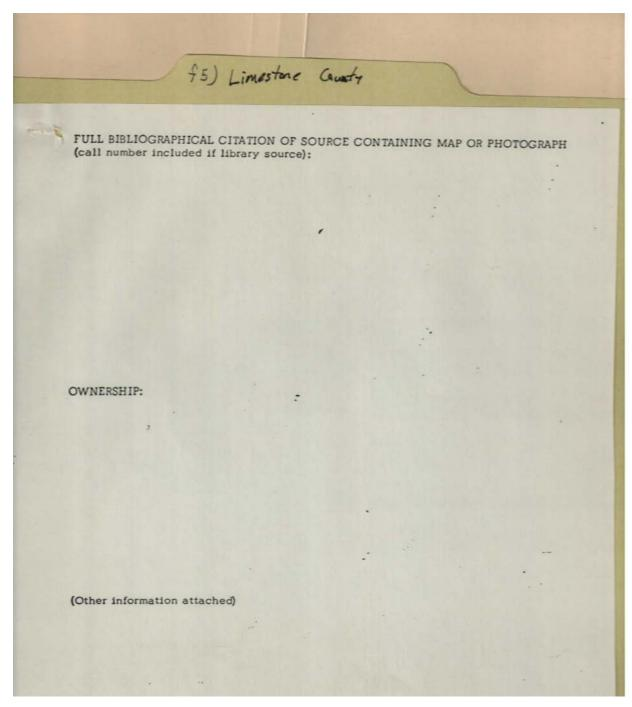
Types:

report

Dates:

Frances Cabaniss Roberts Collection: Series 7, Box 2, Folder 5 **Limestone County Historical Site Survey** Image 8 r07_02-05-000-0191 <u>Content</u>

Contents <u>Index</u> **About**



Names:

Bibliographical Citation

Types:

form

<u>Contents</u> <u>Index</u> <u>About</u>

Table of Contents

Contents Index About

Name & Place Index

Bibliographical Citation 2, 6, 8 Dr. J. J. Pettus Tract 4 Hart, Guy A. 4 Highway Map Limestone County, AL 7 Huntsville, AL 3 Limestone County Maps & Photographs 1 Limestone County, AL <u>4</u>
Map of Limestone County, AL <u>5</u>
Pettus, J. J., Dr. <u>4</u>
Soil Map of Limestone County, AL <u>1</u>
Traffic Flow in Limestone County, AL <u>3</u>

Frances Cabaniss Roberts Collection

Preferred Citation: Frances Cabaniss Roberts Collection, Archives and Special Collections, M. Louis Salmon Library, University of Alabama in Huntsville, Huntsville, AL.

Collection Scope and Content: The Collection of 114 Linear ft. includes a total of 156 Archival Boxes. The Frances Cabaniss Roberts collection covers the historical records of the Cabaniss Roberts family. This collection contains extensive correspondence records of the Cabaniss Roberts family circa 1830 to 1930.

Archives/Special Collections Access Restrictions: None

Conditions Governing Use: This material may be protected under U. S. Copyright Law (Title 17, U.S. Code) which governs the making of photocopies or reproductions of copyrighted materials. You may use the digitized material for private study, scholarship, or research. Though the University of Alabama in Huntsville Archives and Special Collections has physical ownership of the material in its collections, in some cases we may not own the copyright to the material. It is the patron's obligation to determine and satisfy copyright restrictions when publishing or otherwise distributing materials found in our collections.

Provenance: Gift of Johanna Shields on October 28, 2006.



The UAH Archives and Special Collections M. Louis Salmon Library