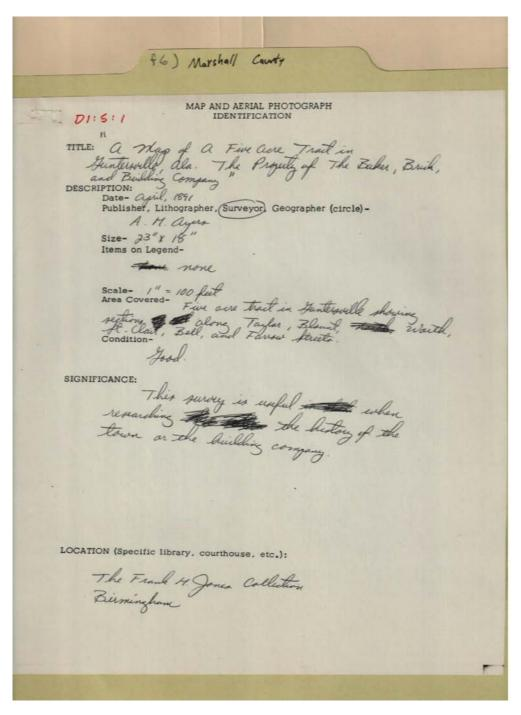
Image 1 r07 02-06-000-0192 Contents Index About



Names:

Ayers, A. M.

Baker Brick & Building Company

Jones, Frank M.

Marshall County Maps

Places:

Birmingham, AL

Marshall County, AL

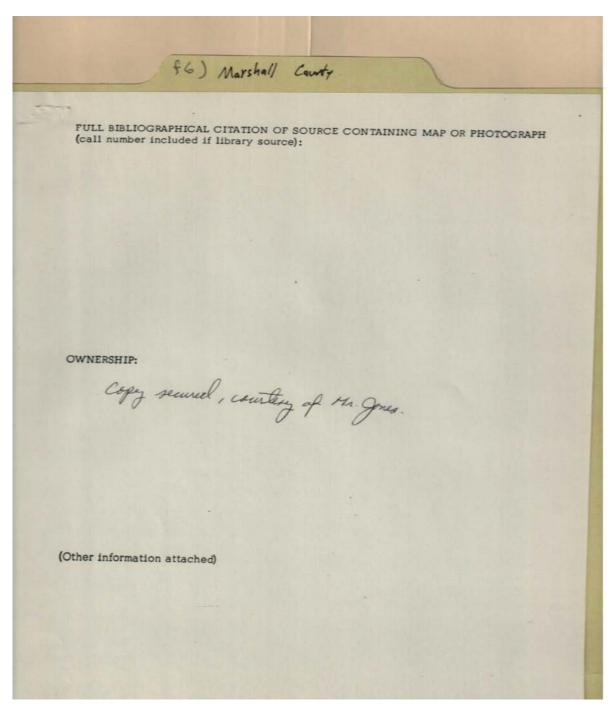
**Types:** 

report

**Dates:** 

Apr 1891

Image 2 r07\_02-06-000-0193 <u>Contents</u> <u>Index</u> <u>About</u>



Names:

Jones, Frank M.

**Types:** 

# Frances Cabaniss Roberts Collection: Series 7, Box 2, Folder 6 **Marshall County Historical Site Survey** Image 3 r07\_02-06-000-0194 <u>Contertion</u>

Contents <u>Index</u> **About** 

96) Marshall County
D1:5:2 MAP AND AERIAL PHOTOGRAPH
TITLE: Olabana Fasden Quadrangle "
DESCRIPTION: Date-ed of fiel 1903 Publisher, Lithographer, Surveyor, Geographer (circle)-  1.5. Fallogical Florida Size- 20" K16"/2" Items on Legend-
Hone
Scale-105,000 1"= 2 mi Area Covered- Mushall County
Condition-
Detailed 1903 topography of the area.
Alabama State Degl. of archives and History Wags and Manuscryt Room. 2nd floor and TVA, maps and Jurys Divers

### Names:

Gadsden Quadrangle, Alabama

### **Places:**

Marshall County, AL

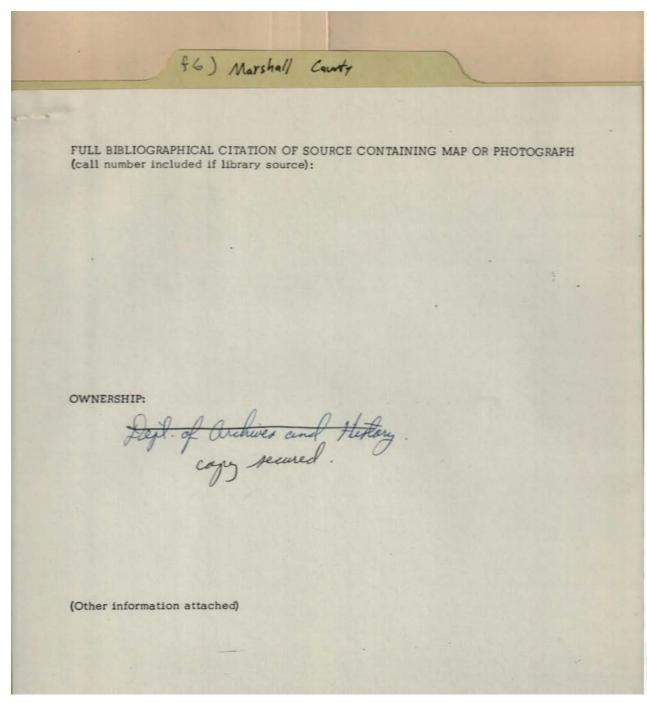
## **Types:**

report

### **Dates:**

Sep 1903

Image 4 r07\_02-06-000-0195 <u>Contents</u> <u>Index</u> <u>About</u>



Names:

Bibliographical Citation

**Types:** 

## **Frances Cabaniss Roberts Collection:** Series 7, Box 2, Folder 6 Marshall County Historical Site Survey Image 5 r07\_02-06-000-0196 Conter

Contents <u>Index</u> **About** 

\$6) Marshall County
DI: 5: 3 MAP AND AERIAL PHOTOGRAPH [7]
Haslen French anadrangle (U.S. Festogical Survey)"
Date 1903 ed., repured 1950  Publisher, Lithographer, Surveyor, Geographer (circle) - U.S. Hoof fures  Chief Herseller - Henry Manually
They in Chard - Albert Thompson  Size- 161/2 × 20  Items on Legend-  None
Scale- 1"= 2 mi. Area Covered- Warshall & and Southwestern De Kalls Counties
Condition- Excellent
SIGNIFICANCE:  Mag dejecting the topography of Marshall Co.  before the advert of TVA. Fait Dynal, Meltonall,  Buck, Henry, and Mc Kee chlands, and the Ft.  Deposit Ferry all appear.
Deposit Ferry all aggins.
LOCATION (Specific library, courthouse, etc.):  County Engineer's Office
Marshall County Courthous annex

Names:

Gadsden Quadrangle, Alabama

Garnett, Henry Neil, Louis

Thompson, Gilbert

**Places:** 

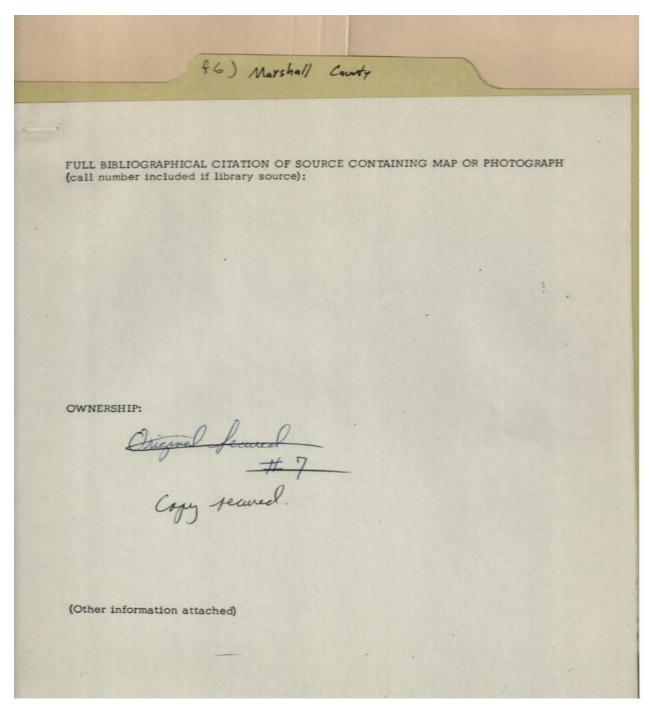
Marshall County, AL

**Types:** 

report

**Dates:** 

Image 6 r07\_02-06-000-0197 <u>Contents</u> <u>Index</u> <u>About</u>



#### Names:

Bibliographical Citation

#### **Types:**

## **Frances Cabaniss Roberts Collection:** Series 7, Box 2, Folder 6 **Marshall County Historical Site Survey** Image 7 r07\_02-06-000-0198 <u>Contertion</u>

Contents <u>Index</u> **About** 

\$6) Marshall Courty
DI: 5:4  MAP AND AERIAL PHOTOGRAPH IDENTIFICATION  TITLE: fail Map  Classinal That  Markell County fleet  DESCRIPTION:  Date-  9   Publisher, Lithographer, Surveyor Geographer (circle) - Field Operations Burgary fails admitions made by  Size- 33/2  Items on Legend-  Scale-   mi. =   inch.  Area Covered-
Marshall Counts  Condition- Good
SIGNIFICANCE: State of the The additions make the of the Sisteman Oliver D. Street make this may the
Such a map of great historic significance.  On the map sty fleet located historic sites, villages, settlements, and structure. The route of settle instance Jackson is also traced. A copy of street's notes and letters relating to the shap have lues secured.  LOCATION (Specific library, courthouse, etc.):
Me « Mes Wright Hoss.  Junterville, als.

Names:

Ross, Wright, Mr. &

Mrs.

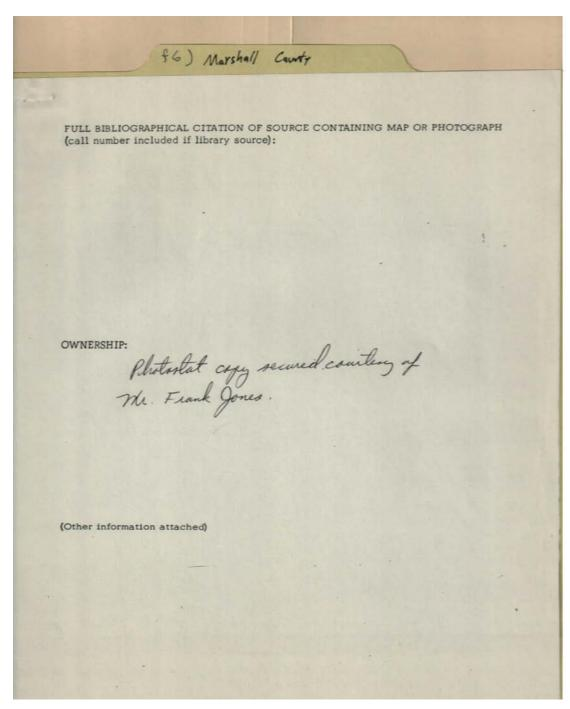
Soil Map Marshall County, AL

Street, Oliver D.

**Types:** report

**Dates:** 

Image 8 r07\_02-06-000-0199 <u>Contents</u> <u>Index</u> <u>About</u>

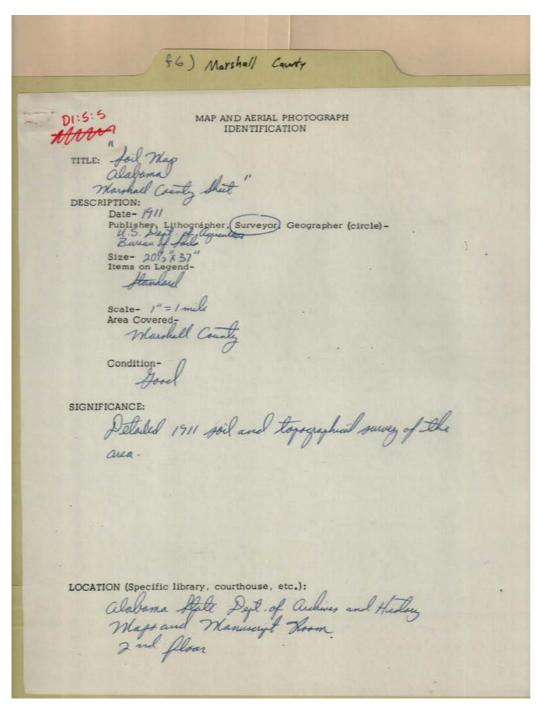


Names:

Jones, Frank M.

**Types:** 

Image 9 r07\_02-06-000-0200 <u>Contents</u> <u>Index</u> <u>About</u>



Names:

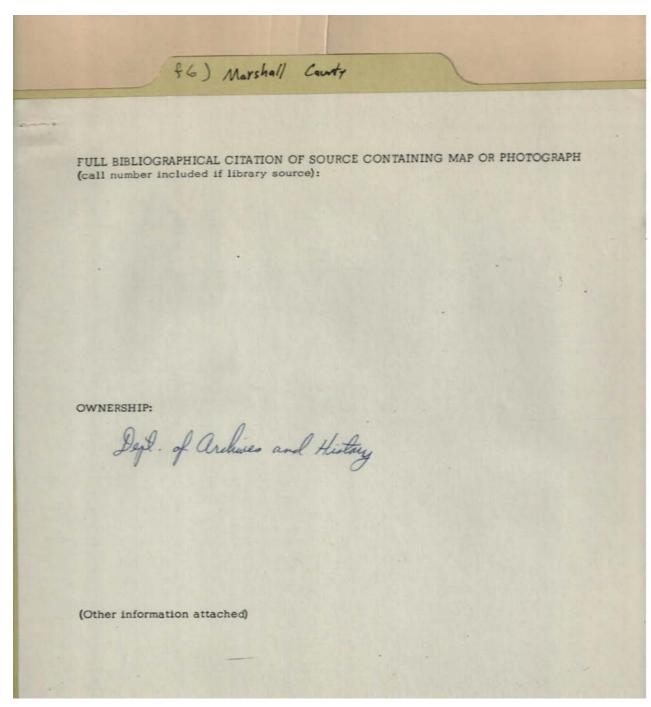
Soil Map Marshall County, AL

**Types:** 

report

**Dates:** 

Image 10 r07\_02-06-000-0201 Contents Index About



#### Names:

Bibliographical Citation

#### **Types:**

# Frances Cabaniss Roberts Collection: Series 7, Box 2, Folder 6 **Marshall County Historical Site Survey** Image 11 r07\_02-06-000-0202 <u>Conto</u>

Contents <u>Index</u> **About** 

96) Marshall County
MAP AND AERIAL PHOTOGRAPH IDENTIFICATION  TITLE: A Map of Marshall County Alabama, A Complete alithral of Marshall County Alabama  DESCRIPTION:  Date- 1932  Publisher, Lithographer, Surveyor, Geographer (circle)- Elbert of Chandler, Data furnished by T. Hawey  Size- 40" 8 46"  Items on Legend- Tournelly bines Electron meints creeks church stores  John lines School histories railroads whose postoffices  Rang lines Town limbs spring rendered invested town  Scale- 1 mi = 14 min.  Area Covered-  Marshall County
SIGNIFICANCE: This 1932, completed before the time depicts in some detail all to the all village and historic inter flooded by TVA. (i.e. Foot Depost) this a must for the study of Marshall County's history. Also agreeing on the map is grants the name of school districts, 1930 pap, and stabilies of arab, allustrall, Boas, and Buntervalls.  LOCATION (Specific library, courthouse, etc.):  Marshall Country  Tax assessor's Office.

Names:

Chandler, Elbert R.

Marshall County Map

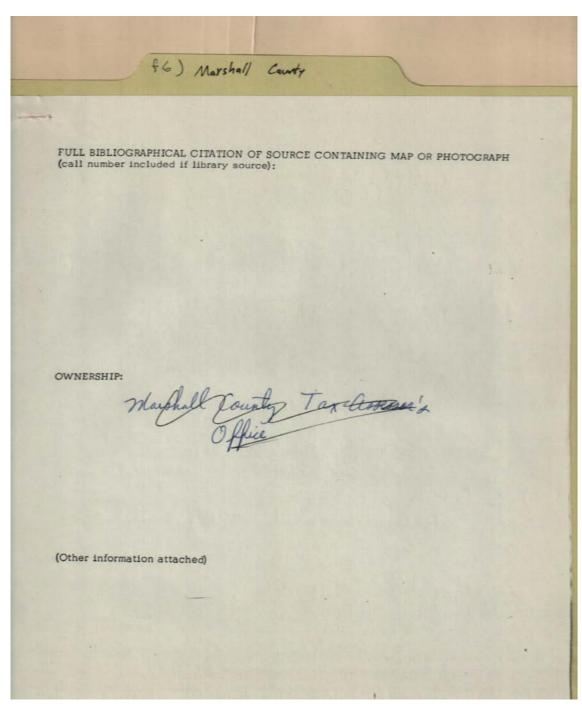
Wright, T. Harvey

**Types:** 

report

**Dates:** 

Image 12 r07\_02-06-000-0203 <u>Contents</u> <u>Index</u> <u>About</u>



#### Names:

Bibliographical Citation

#### **Types:**

## **Frances Cabaniss Roberts Collection:** Series 7, Box 2, Folder 6 Marshall County Historical Site Survey Image 13 r07\_02-06-000-0204 Conte

Contents <u>Index</u> **About** 

\$6) Marshall County
MAP AND AERIAL PHOTOGRAPH IDENTIFICATION  TITLE: "Rural Delivery Routes, Marshall County, alabama"
DESCRIPTION:  Date- 1932  Publisher, Lithographer (Surveyor), Geographer (circle)-  Post Office Department  Size- 381/2" 140"  Items on Legend- post office, post office disc., church,  school, house, road, and route  Scale- 1"= 1 mill  Area Covered-
Condition- good  SIGNIFICANCE:  Step detailed top-graphic map digiting sites, structure, landmarks, and roads within the region.
LOCATION (Specific library, courthouse, etc.):  Fibrary of Congues  Majo Division  Copy secured

### Names:

Rural Delivery Routes Map

## Places:

Marshall County, AL

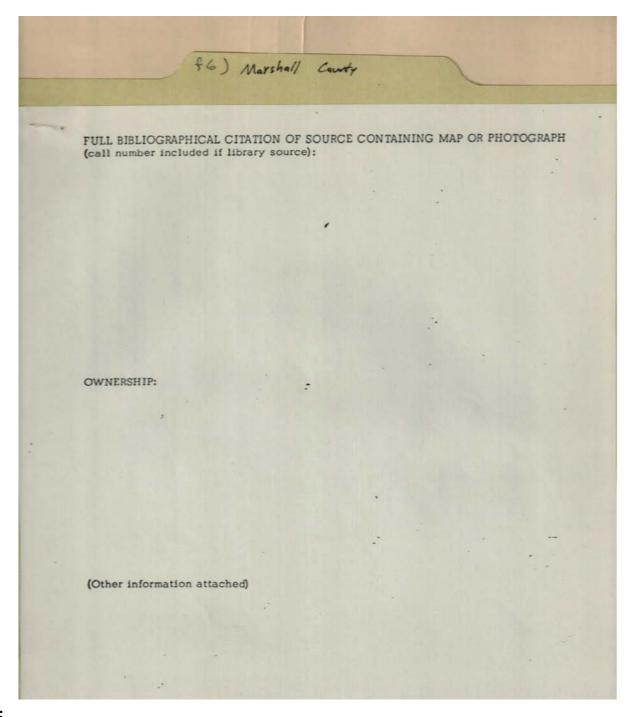
## **Types:**

report

### **Dates:**

## Frances Cabaniss Roberts Collection: Series 7, Box 2, Folder 6 **Marshall County Historical Site Survey** Image 14 r07\_02-06-000-0205 <u>Conte</u>

Contents <u>Index</u> **About** 



#### Names:

Bibliographical Citation

### **Types:**

## **Frances Cabaniss Roberts Collection:** Series 7, Box 2, Folder 6 Marshall County Historical Site Survey Image 15 r07\_02-06-000-0206 Conte

Contents <u>Index</u> **About** 

\$6) Marshall County
MAP AND AERIAL PHOTOGRAPH IDENTIFICATION  TITLE: "Fereral Highway and Transgolathor Map, Marshall County Alabama"  DESCRIPTION: Date-193? Publisher, Lithographer, Surveyor) Geographer (circle)- Alabama flate Highway Degalment  Size-36" x 46" Items on Legend-  Tlandered husy map legend (detailed  topographe)  Scale-1" - I mule Area Covered-  Clabama  Condition-  good  SIGNIFICANCE:  Cetailed county topographic map  locating sites, structures, roads, and  Landmarks in the area
LOCATION (Specific library, courthouse, etc.):
Telliary of Congress Maya Division copy secund

Names:

Highway Map Marshall County, AL

**Types:** 

report

**Dates:** 

## **Frances Cabaniss Roberts Collection:** Series 7, Box 2, Folder 6 Marshall County Historical Site Survey Image 16 r07\_02-06-000-0207 <u>Conte</u>

Contents <u>Index</u> **About** 

\$6) Marshall County
MAP AND AERIAL PHOTOGRAPH
TITLE: "Traffic Flow Map Marshall County alabama"
DESCRIPTION: Sign: 18" x 22 1/2" Pulgarer Chabring State Highway Department Date: 1938 Items on Legend- Flandard
Scale- 1"= 2 miles Area Covered- Marshall County  Condition-
SIGNIFICANCE: Useful for the location of primitive roads, and buildings and structures, and historic
Hertage Room of Huntaulle Public Filtrary  Full Bibliographical citation of source containing map or photograph  (call number included if library source):
OWNERSHIP:
Huntsville Public Library
(Other information attached)

Names:

Traffic Flow Map Marshall County, AL

**Places:** 

Huntsville, AL

**Types:** 

report

**Dates:** 

## **Frances Cabaniss Roberts Collection:** Series 7, Box 2, Folder 6 Marshall County Historical Site Survey Image 17 r07\_02-06-000-0208 Conto

Contents <u>Index</u> **About** 

\$6) Marshall County
DI: 5: 49  MAP AND AERIAL PHOTOGRAPH IDENTIFICATION  TITLE: Foculion cludy of Control Monuments and Bench Marks, Gunterwells, ale. Quadrangle. Quad 83."
Marks, Huntersville, ale. Quadrangle. aluad 83."  DESCRIPTION: Date- 1940
Publisher, Lithographer Surveyor Geographer (circle) -  TVH  Size- II' x 16 's'  Items on Legend- Marker, position only Marker, position only Marker, position and elevations Bush mark, elevation only Scale- I'= 1'3 mi (app.)  Area Covered-  Quad 83 - Marshall Co.
Condition- Good
SIGNIFICANCE: This is a topographic map which can be very helpful in locating historic sites and structures in the Marshall Co. area.
LOCATION (Specific library, courthouse, etc.):  Crusty Engineer's Office  Marshall Co. Courthouse annex.

### Names:

Monuments & Benchmarks Map

## Places:

Marshall County, AL

## **Types:**

report

### **Dates:**

**Frances Cabaniss Roberts Collection:** Series 7, Box 2, Folder 6 Marshall County Historical Site Survey
Image 18 r07\_02-06-000-0209 Conte

Contents <u>Index</u> **About** 

f6) Marshall County
FULL BIBLIOGRAPHICAL CITATION OF SOURCE CONTAINING MAP OR PHOTOGRAPH (call number included if library source):  Tennessee Vulley Authority, Majo and Jurveys Division . Popition , Elevations and Descriptions of Control Monuments and Beach Marks.  Abattanage Blountswells ala - Quadrangle : No. ??, Hunterwill, ala - Quadrangle : No. 83, Inead als - Owalrangle : No. 84. Chattanooga : TVA, Maja and Furveys Division, 1940:
Ownership:  Original Secured  Copy secured. ###
(Other information attached)

### Names:

Monuments & Benchmarks Map

## **Types:**

report

## **Dates:**

## **Frances Cabaniss Roberts Collection:** Series 7, Box 2, Folder 6 Marshall County Historical Site Survey Image 19 r07\_02-06-000-0210 Contents

<u>Index</u> **About** 

86) Marshall County	
- J Waller	
DI:5:49 MAP AND AERIAL PHOTOGRAPH [2]	
TITLE: "albertvelle Quadrangle Celabama - Marshall Ct. 7.5 Minute Jeries (Topographie) 90-5W  DESCRIPTION: 1947	
Publisher Lithographer (Surveyor) Geographer (circle)- Publisher - Helogical Junes Size- 714 Size- 22" 1 26"/2" Items on Legend- No legend (detailed logographe map)	
Scale- 1:24000 Area Covered- Collectivelle Maddenelle of 184001  Condition- Fair	
SIGNIFICANCE: Detailed topographic map useful in location old structures, sites, and roads in the albertuilly	
ava.	
County Engineer's Office Markall Co. Countherse annex	

### Names:

Albertville Quadrangle Map

## Places:

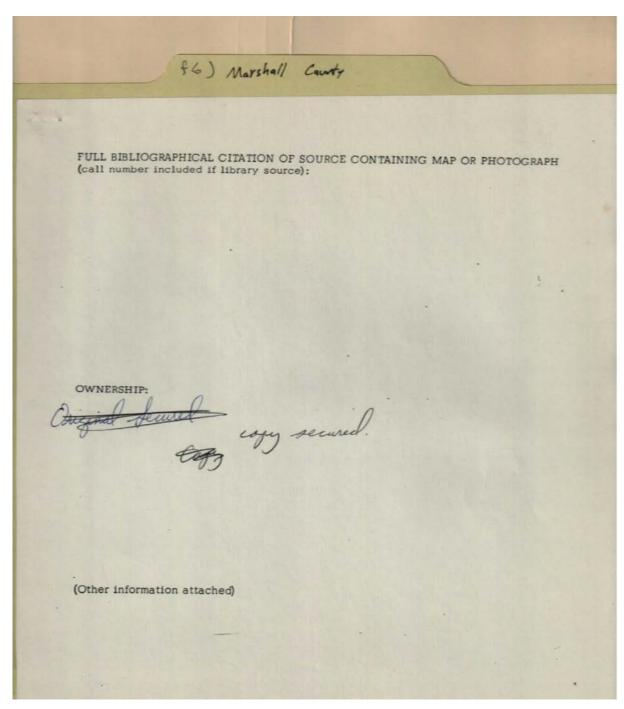
Marshall County, AL

## **Types:**

report

### **Dates:**

Image 20 r07\_02-06-000-0211 <u>Contents</u> <u>Index</u> <u>About</u>

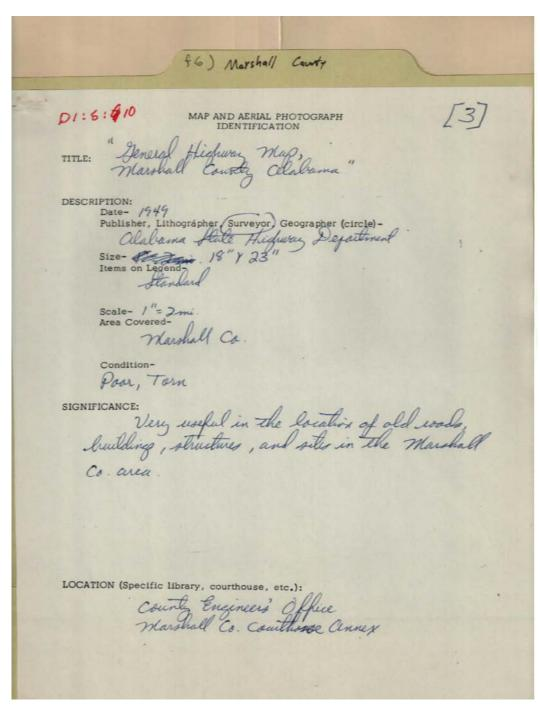


#### Names:

Bibliographical Citation

#### **Types:**

Image 21 r07\_02-06-000-0212 <u>Contents</u> <u>Index</u> <u>About</u>



Names:

General Highway Map Marshall County, AL

**Places:** 

Marshall County, AL

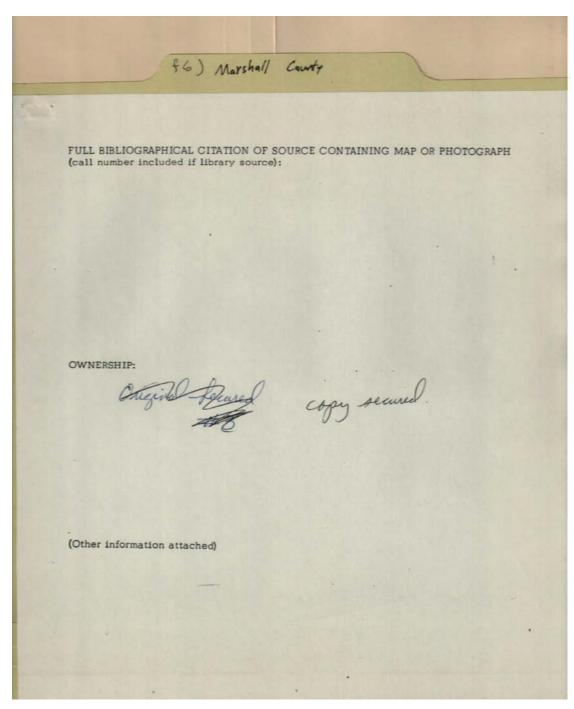
**Types:** 

report

**Dates:** 

Frances Cabaniss Roberts Collection: Series 7, Box 2, Folder 6 **Marshall County Historical Site Survey** Image 22 r07\_02-06-000-0213 <u>Conto</u>

Contents <u>Index</u> **About** 



#### Names:

Bibliographical Citation

#### **Types:**

## **Frances Cabaniss Roberts Collection:** Series 7, Box 2, Folder 6 Marshall County Historical Site Survey Image 23 r07\_02-06-000-0214 <u>Conto</u>

Contents <u>Index</u> **About** 

96) Marshall County
DI:5:411  MAP AND AERIAL PHOTOGRAPH IDENTIFICATION  TITLE: Clabama State Hickney Department  Project No. F-310(2)  DESCRIPTION:  Date-July 1967  Publisher, Lithographer, Surveyor) Geographer (circle)-  Clabama State Huy Dept  Size-21" X 25 (app)  Items on Legend-  Centulinge  Description:  Size-21" X 25 (app)  Lems on Legend-  Centulinge  Description:  Size-1" = 200  Area Covered-  Area Covered-  Area Covered-  Area Covered-  Area Covered-  Condition-  Exallent
This highway map dejute the night of war alone U.S. Hury 231 in area of old stageoush stops (i.e. Clark's Tavera) in Warshall Co.
LOCATION (Specific library, courthouse, etc.):
County Engineer's Office Marshall County Courthouse annex

Names:

Right of Way Map

**Places:** 

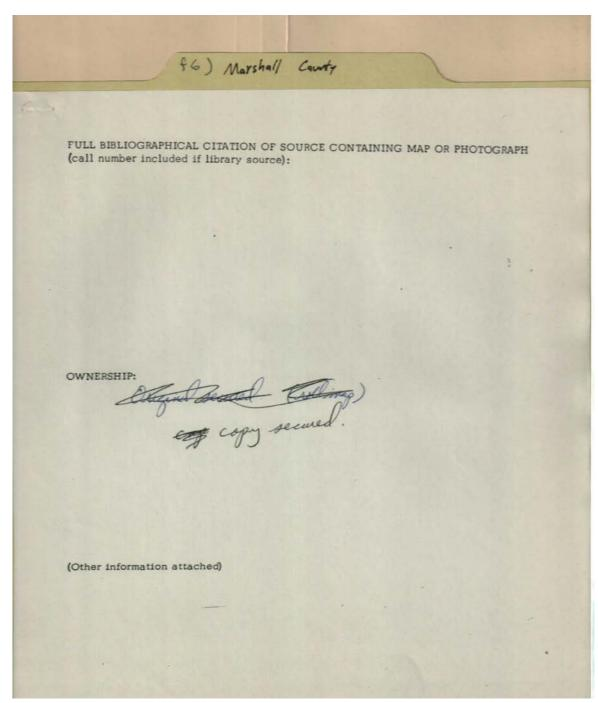
Marshall County, AL

**Types:** 

report

**Dates:** 

Image 24 r07\_02-06-000-0215 <u>Contents</u> <u>Index</u> <u>About</u>

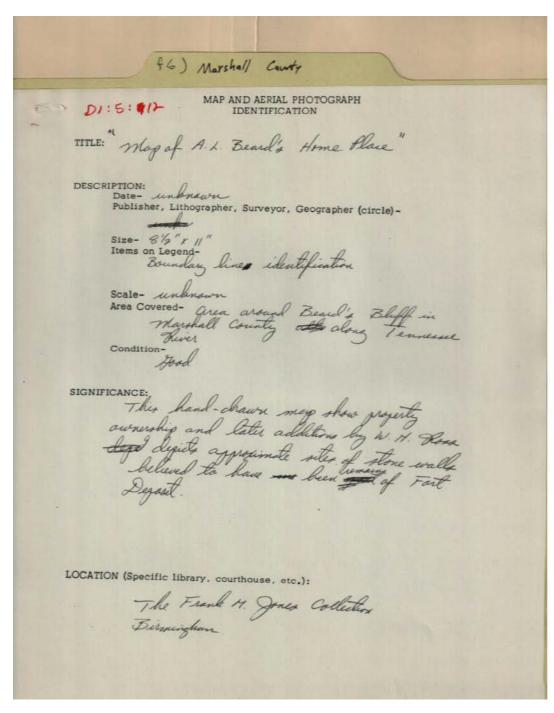


#### Names:

Bibliographical Citation

#### **Types:**

Image 25 r07\_02-06-000-0216 Contents Index About



Names:

A. L. Beard Home Place Map

Beard, A. L. Fort Deposit Ruins

Jones, Frank M. Ross, W. H.

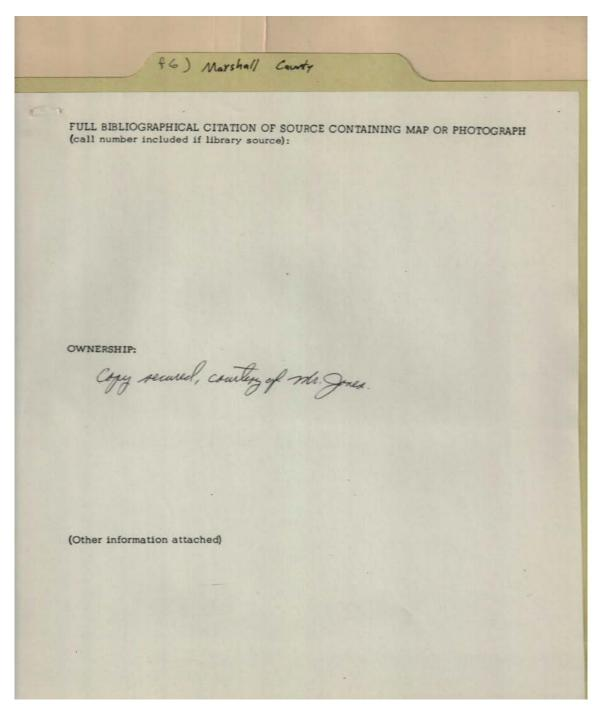
Places:

Birmingham, AL

**Types:** 

report

Image 26 r07\_02-06-000-0217 <u>Contents</u> <u>Index</u> <u>About</u>



#### Names:

Bibliographical Citation

#### **Types:**

# Frances Cabaniss Roberts Collection: Marshall County Historical Site Survey Contents Index About Series 7, Box 2, Folder 6

## **Table of Contents**

<u>Image 1</u> (r07_02-06-000-0192)	<u>Image 9</u> (r07_02-06-000-0200)	Image 17 (r07_02-06-000-0208)	<u>Image 25</u> (r07_02-06-000-0216)
<u>Image 2</u> (r07_02-06-000-0193)	<u>Image 10</u> (r07_02-06-000-0201)	Image 18 (r07_02-06-000-0209)	<u>Image 26</u> (r07_02-06-000-0217)
<u>Image 3</u> (r07_02-06-000-0194)	<u>Image 11</u> (r07_02-06-000-0202)	<u>Image 19</u> (r07_02-06-000-0210)	<b>Table of Contents</b>
<u>Image 4</u> (r07_02-06-000-0195)	<u>Image 12</u> (r07_02-06-000-0203)	<u>Image 20</u> (r07_02-06-000-0211)	Name & Place Index
<u>Image 5</u> (r07_02-06-000-0196)	<u>Image 13</u> (r07_02-06-000-0204)	<u>Image 21</u> (r07_02-06-000-0212)	<b>About the Collection</b>
<u>Image 6</u> (r07_02-06-000-0197)	<u>Image 14</u> (r07_02-06-000-0205)	<u>Image 22</u> (r07_02-06-000-0213)	
<u>Image 7</u> (r07_02-06-000-0198)	<u>Image 15</u> (r07_02-06-000-0206)	<u>Image 23</u> (r07_02-06-000-0214)	
<u>Image 8</u> (r07_02-06-000-0199)	<u>Image 16</u> (r07_02-06-000-0207)	Image 24 (r07_02-06-000-0215)	

# Frances Cabaniss Roberts Collection: Marshall County Historical Site Survey Contents Index About Series 7, Box 2, Folder 6

## Name & Place Index

A. L. Beard Home Place Map <u>25</u>	Marshall County Maps <u>1</u>
Albertville Quadrangle Map <u>19</u>	Marshall County Map 11
Ayers, A. M. <u>1</u>	Marshall County, AL <u>1</u> , <u>3</u> , <u>5</u> , <u>13</u> , <u>17</u> , <u>19</u> , <u>21</u> , <u>23</u>
Baker Brick & Building Company <u>1</u>	Monuments & Benchmarks Map 17, 18
Beard, A. L. <u>25</u>	Neil, Louis <u>5</u>
Bibliographical Citation <u>4</u> , <u>6</u> , <u>10</u> , <u>12</u> , <u>14</u> , <u>20</u> , <u>22</u> , <u>24</u> , <u>26</u>	Right of Way Map 23
Birmingham, AL <u>1</u> , <u>25</u>	Ross, W. H. <u>25</u>
Chandler, Elbert R. 11	Ross, Wright, Mr. & Mrs. 7
Fort Deposit Ruins <u>25</u>	Rural Delivery Routes Map 13
Gadsden Quadrangle, Alabama <u>3</u> , <u>5</u>	Soil Map Marshall County, AL 7, 9
Garnett, Henry <u>5</u>	Street, Oliver D. 7
General Highway Map Marshall County, AL 21	Thompson, Gilbert <u>5</u>
Highway Map Marshall County, AL 15	Traffic Flow Map Marshall County, AL 16
Huntsville, AL <u>16</u>	Wright, T. Harvey 11
Jones, Frank M. 1, 2, 8, 25	

## **Frances Cabaniss Roberts Collection**

**Preferred Citation:** Frances Cabaniss Roberts Collection, Archives and Special Collections, M. Louis Salmon Library, University of Alabama in Huntsville, Huntsville, AL.

**Collection Scope and Content:** The Collection of 114 Linear ft. includes a total of 156 Archival Boxes. The Frances Cabaniss Roberts collection covers the historical records of the Cabaniss Roberts family. This collection contains extensive correspondence records of the Cabaniss Roberts family circa 1830 to 1930.

Archives/Special Collections Access Restrictions: None

Conditions Governing Use: This material may be protected under U. S. Copyright Law (Title 17, U.S. Code) which governs the making of photocopies or reproductions of copyrighted materials. You may use the digitized material for private study, scholarship, or research. Though the University of Alabama in Huntsville Archives and Special Collections has physical ownership of the material in its collections, in some cases we may not own the copyright to the material. It is the patron's obligation to determine and satisfy copyright restrictions when publishing or otherwise distributing materials found in our collections.

Provenance: Gift of Johanna Shields on October 28, 2006.



The UAH Archives and Special Collections M. Louis Salmon Library