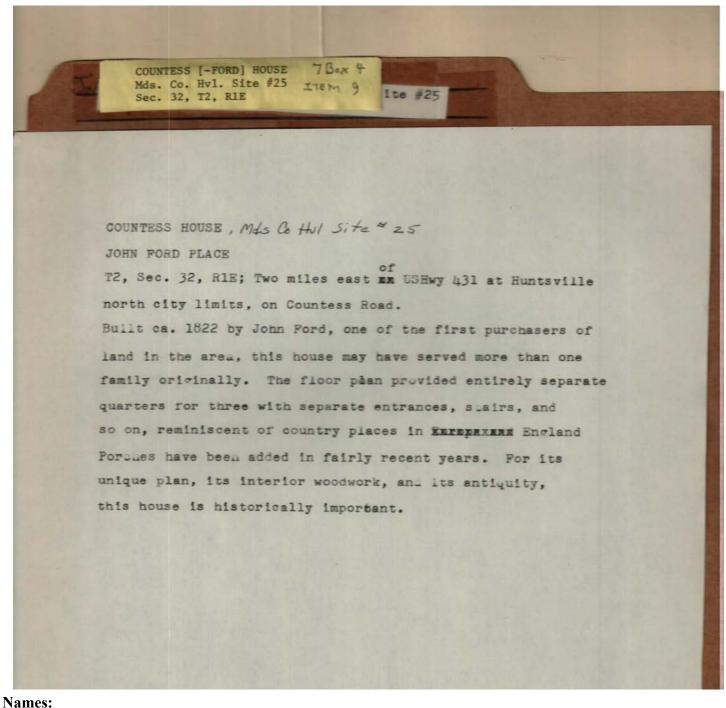
Frances Cabaniss Roberts Collection: Series 7, Box 4, Item 9Countess [John Ford] House, built circa 1822 - Madison Co. - Huntsville Site #25, Sec. 32, T2, R1EImage 1r0704-00-009-0108ContentsIndexAbout



Countess House

Ford, John

John Ford Place

Madison County, AL

Types:

Places:

essay

Frances Cabaniss Roberts Collection:Series 7, Box 4, Item 9Countess [John Ford] House, built circa 1822 - Madison Co. - Huntsville Site #25, Sec. 32, T2, R1EImage 2r07_04-00-009-0109ContentsIndexAbout

	COUNTESS [-F Mds. Co. Hv] Sec. 32, T2,	ORD] HOUSE . Site #25 R1E	7 Box 4 Item 9	te #25	-			
			-	1>	10 C			
			and the second division of the second divisio		×	a segure		
	united Stat	ES DEPARTMENT	OF THE INTERIOR		574TE		7	
					Alabama COUNTY		-	
		GISTER OF H	ISTORIC PLACE	S	Madison FOR NPS (ISE ONE Y	-	
	(Type all entri	s - complete a	pplicable sections		ENTRY NUMBE		1	
E	. NAME	- comprete a	ppricaore accircus		Contractory of the local division of the loc	and the second state	-	
-	COMMON:	20	and shares			1		
	AND'OR HISTORIC			- Y	and the second		1	
12	John Ford Place		and the second	10100			-	
-	EDCATION STREET AND NUMBER: T2 Huntsville city	,Sec.32,	RIE; Two mil	es ea	st of UShwy	431 at	7	
	Huntsville city	limits, or	i councess r				1	
	*		CODE CO	UNTER .		. cobe		
_	Alabama	A		adisor	n		-	
13	CLASSIFICATION CATEGORY	1	OWNERSHIP		STATUS	ACCESSIBLE	1	
	(Check One)	(7) P. 424	Public Acquisition		X Occupied	TO THE PUBLIC	-	
	District Z Building	Public Private	D In Process		Unscrupied	C Restricted		
	D Object	Beth	Being Con	sidered	Preservation work in progress	No No		
	PRESENT USE (Check One or)	tore as Appropriate	0	111	1			
	Apricultural 00	evernment	🗇 Park 🕅 Private Residence] Transportation] Other (Specify)	Comments	-	
	Commercial I M	ilitory.	C Religious	-				
-	A DECK DEPARTMENT AND A DECK	useum	Scientific					
4	OWNER OF PROPERTY	1. F.						
	S. S. Countess	1	telephone 85	2-5228	5		19.5	
	Countess Road			TAVATE.		CODE		
	Manidianville			Alal	рала			
5		RIPTION					60	
	Madison County	Courthous	ie	-			COUNTY	
	STREET AND NUMBER					Territoria de la competitione de la	-	
	CITY OR TOWN.			STATE		CODE		
	Huntsville		the second	Alaba				
6.	REPRESENTATION IN EXISTING SURVEYS							
	2) TA	RCOA surve	State County X Local			ENANN NUMBER		
	REPRESENTATION IN EXISTING SURVEYS TITLE OF SURVEY: 1) Madison County Historical Survey 2) TARCOT survey DATE OF SURVEY 1) 1968 2) 1974 Federal State County I Lovel DEPOSITORY FOR SURVEY RECORDS: History Department; University of Alabama in Huntaville STREET ACO MUMBER.							
	History Departm	ent; Unive	rsity of Al	abama	in Huntsvil	10	1018	
	University Driv		TO COMP	ISTATE		CODE	ONL	
	CITY OR TOWNI			Alaba	ama	CODE	Y DATE	
	Huntsville							

Names:

Countess Home Countess, S. S.

Places:

Madison County, AL

Types:

inventory

Ford, John

Madison County Historical Survey TARCOG

Frances Cabaniss Roberts Collection: Series 7, Box 4, Item 9Countess [John Ford] House, built circa 1822 - Madison Co. - Huntsville Site #25, Sec. 32, T2, R1EImage 3r07_04-00-009-0110ContentsIndexAbout

	ESS [-FORD] HOUSE 78.x 4	All of the local division of the	A State of the second s
	Co. Hv1. Site #25 ITEM 9	1te #25	
occr o		The second se	
7. DESCRIPTION	T	(Check One)	
CONDITION	Excellent Good Feir	Deteriorated Ruin	s Unexposed
	(Check One)		Original Site
DESCRIBE THE P	PRESENT AND ORIGINAL (If known) PHYSIC		
	ory brick house with att		
structi	ion. Original house had	eight main rooms	built on an
unusual open in	plan. Two entrance doo to two rooms, which are	rs on the front of	of the house
by mean	s of stairs and a landi	ng. This stair o	pens into one
of the	two upstairs rooms on t	he front of the h	ouse. There
1.5 no ce	entral stairway hall. T ms downstairs in the el	here are two room	s upatairs an
rooms in	n the ell can be reached	d only by stairs	from one of
the down	nstairs rooms and do no The roof is sabled, and	t connect with th	e front of the
center e	end and one interior.	The foundation is	of cut lime-
	Both entrance doors has are original with nine		
apparent	tly been changed during	the late Victori	an period.
Interior	r woodwork mostly Federa	al, although ther	e is a ^c reek
	mantel of wood. Chairs original. Some of the		
House is	s made of handmade brick to tradition. All wall	c and made on the	place, ac-
coram	to tradition. All wall	is are chree bric.	A UNICK
Schoolho	ouse remains on the plac	ce. It is tworoo	ms, two-
tached t	and of frame construct! to each side.	ion. Sheds have	been at-
Present	porches are not part of	f the original con	nstruction.
	A. 4.		
	ere the second second second		
	an a		
	na ann a dhaon a dao Turainn an		20 1 1 1 1 1
	an tana a da an an		


Names:

Countess Home Features

Types:

inventory

Frances Cabaniss Roberts Collection: Series 7, Box 4, Item 9Countess [John Ford] House, built circa 1822 - Madison Co. - Huntsville Site #25, Sec. 32, T2, R1EImage 4r07_04-00-009-0111ContentsIndexAbout




Names:

Countess Home

Types:

photo

Frances Cabaniss Roberts Collection: Series 7, Box 4, Item 9Countess [John Ford] House, built circa 1822 - Madison Co. - Huntsville Site #25, Sec. 32, T2, R1EImage 5r07_04-00-009-0112ContentsIndexAbout



Types: photo

Frances Cabaniss Roberts Collection: Series 7, Box 4, Item 9Countess [John Ford] House, built circa 1822 - Madison Co. - Huntsville Site #25, Sec. 32, T2, R1EImage 6r07_04-00-009-0113ContentsIndexAbout

5	COUNTESS [-FORD] Mds. Co. Hvl. Si Sec. 32, T2, R1E	lte #25	TB-X		#25	+		Carl Carl
	Form 10-301 UNITED : (Dec. 1968)	STATES DE	PARTMENT O	F THE INTE	RIOR		STATE	
			AL PARK SER				Alabama	and the second second
	NATIONAL	REGIST	ER OF HIS	STORIC P	LACES		Madison	
		PROPE	RTY MAP F	ORM			FOR NPS	USE ONLY
n .		entries - a	ttach to or e	inclose wi	th map)		ENTRY NUMP	ER DAT
	I. NAME	190.05	1.11.1.1	201.00	100		-	-
D	common: Countess	home		_		_		
	AND/OR HISTORICE JO				all contracts	and the second	Sector States	-
,	STREET AND NUM BERT	2, Sec	.32, R11	B; Two	miles e	east of	US hwy L	31 at
	Huntsville Cit	ty lim	its, on	Counte	ess Rd.	-		-
2		-	Ti li s			-	and the second	-
•	STATE:			000	COUNTY			002
6	Alabama MAP_REFERENCE	100 P.C.	Carl State	-	nadis	on	and the state of	-
	SOURCE						10.00	
	SCALE:			-				
	DATES		The second	1.00				-
E	REQUIREMENTS	and the second						
	TO BE INCLUDED ON ALL 1. Property broundaria 2. North arrow. 3. Latitude and langit	ez where re						
-	Property broundarie North arrow. Latitude and langit	es where re rude seferer		THE INTER	IOR		ITATE	
:	Property broundaria North arrow. Latitude and langit UNITED ST	ATES DEPA	RTMENT OF			-	Alabama Sounty	
	Property broundaria North arrow. Letitude and langit UNITED ST NATIONAL F	ATES DEPA NATIONAL REGISTE	RTMENT OF PARK SERVI R OF HIST	ORIC PL		-	Alabama COUNTY Madison	
	1. Property broundaria 2. North arraw. 3. Latitude and langit UNITED ST UNITED ST NATIONAL R PROPERT	ATES DEPA NATIONAL REGISTE	RTMENT OF PARK SERVI R OF HIST OGRAPH I	ORIC PL	ACES	-	Alabama COUNTY Madison FOR NPS US	
	1. Property broundaria 2. North arrow. 3. Latifude and langit UNITED ST UNITED ST NATIONAL R PROPERT (Typo all entries	ATES DEPA NATIONAL REGISTE	RTMENT OF PARK SERVI R OF HIST OGRAPH I	ORIC PL	ACES	-	Alabama COUNTY Madison	
1.	1. Property broundering 2. North arrow. 3. Latitude and longit UNITED ST UNITED ST NATIONAL R PROPERT (Typo all entries NAME	ATES DEPA NATIONAL REGISTE TY PHOT s - attach	RTMENT OF PARK SERVI R OF HIST OGRAPH I	ORIC PL	ACES	-	Alabama COUNTY Madison FOR NPS US	
-		ATES DEPA NATIONAL REGISTE TY PHOT s - attach	RTMENT OF PARK SERVI R OF HIST OGRAPH I to or enclos	ORIC PL	ACES	-	Alabama COUNTY Madison FOR NPS US	
-	1. Property brounderin 2. North arrow. 3. Latitude and longit UNITED ST UNITED ST NATIONAL F PROPERT (Typo all entries NAME common: Jountess ANDCOR MISTION LOCATION	ATES DEPARATIONAL REGISTE TY PHOT S - attach S Home Pord 1	RTMENT OF PARK SERVI R OF HIST OGRAPH I to or enclos	ORIC PL FORM e with pho	ACES		Alabama COUNTY Madison FOR NES US ENTRY NUMBE	B DATE
-		ATES DEPARATIONAL REGISTE TY PHOT s - attach S Home Pord 1 Sec.	RTMENT OF PARK SERVI R OF HIST OGRAPH I to or enclos	ORIC PL FORM to with pho	ACES Mograph)		Alabama COUNTY Madison FOR NES US ENTRY NUMBE	B DATE
-	1. Property brounderin 2. North arrow. 3. Latitude and longit UNITED ST UNITED ST NATIONAL F PROPERT (Typo all entries NAME common: Jountess ANDCOR MISTION LOCATION	ATES DEPARATIONAL REGISTE TY PHOT s - attach S Home Pord 1 Sec.	RTMENT OF PARK SERVI R OF HIST OGRAPH I to or enclos	ORIC PL FORM to with pho	ACES Mograph)		Alabama COUNTY Madison FOR NES US ENTRY NUMBE	B DATE
-	1. Property brounderin 2. North errow. 3. Letitude and lengit UNITED ST UNITED ST NATIONAL F PROPERT (Typo all entries NAME COMMON: John LOCATION STREET AND NUMBERT2, Huntsville City City on Toems.	ATES DEPARATIONAL REGISTE TY PHOT s - attach S Home Pord 1 Sec.	RTMENT OF PARK SERVI R OF HIST OGRAPH I to or enclos	ORIC PL FORM e with pho to the pho countes	ACES Mograph) 111es es s Road		Alabama COUNTY Madison FOR NES US ENTRY NUMBE	l at
2	1. Property broundering 2. North errow. 3. Letitude and lengit UNITED ST. UNITED ST. NATIONAL F PROPERT (Type all entries NAME common. Jountess NAME common. Jountess NAME LOCATION STREET AND NUMBERT2, Hunts ville City errom. state: Alshems	ATES DEPARATIONAL REGISTE TY PHOT s - attach S Home Pord 1 Sec.	RTMENT OF PARK SERVI R OF HIST OGRAPH I to or enclos	ORIC PL FORM e with pho to the pho countes	ACES Mograph) illes ea s Road	st of	Alabama COUNTY Madison FOR NES US ENTRY NUMBE	B DATE
2	1. Property brounderin 2. North orrow. 3. Latitude and longit UNITED ST. NATIONAL F PROPERT (Type all entries NAME COMMON: Jountess ANDE COMMON: Jountess ANDE COMMON: Jountess ANDE COMMON: Jountess ANDE STATE: Alabama PHOTO REFERENCE	ATES DEPA NATIONAL REGISTE TY PHOT s - attach 9 Home Pord 1 Sec. 1 7 limit	RTMENT OF PARK SERVI R OF HIST OGRAPH I to or enclose place 32, R1E; 55, on C	ORIC PL FORM e with pho to the pho countes	ACES Mograph) 111es es s Road	st of	Alabama COUNTY Madison FOR NES US ENTRY NUMBE	a DATE
2		ATES DEPA ATES	RIMENT OF PARK SERV OGRAPH I to or enclos place 32, R1E; 58, on C	ORIC PL FORM o with pho t Two m countes	ACES Mograph) niles es s Road countr: Madiso	st of	Alabama County Madison For Mrs US ENTRY NUMBE US NWY 43	l at
2		ATES DEPA ATES	RIMENT OF PARK SERV OGRAPH I to or enclos place 32, R1E; 58, on C	ORIC PL FORM o with pho t Two m countes	ACES Mograph) niles es s Road countr: Madiso	st of	Alabama County Madison For Mrs US ENTRY NUMBE US NWY 43	l at
		ATES DEPA ATES	RIMENT OF PARK SERV OGRAPH I to or enclos place 32, R1E; 58, on C	ORIC PL FORM o with pho t Two m countes	ACES Mograph) niles es s Road countr: Madiso	st of	Alabama County Madison For Mrs US ENTRY NUMBE US NWY 43	l at
1. (2)		ATES DEPA NATES DEPA NATIONAL REGISTE RY PHOT s - attach s Home Pord 1 Sec. 2 r limit	RIMENT OF PARK SERV OGRAPH I to or enclos place 32, R1E; 58, on C	ORIC PL FORM o with pho t Two m countes	ACES Mograph) niles es s Road countr: Madiso	st of	Alabama County Madison For Mrs US ENTRY NUMBE US NWY 43	l at
1. (2)		ATES DEPA NATES DEPA NATIONAL REGISTE RY PHOT s - attach s - Rome Pord : Sec. : r limit s - Mond in 174 co6, Ceu	RTMENT OF PARK SERVI R OF HIST OGRAPH I to or enclos place 32, R1E; ts; on C	ORIC PL FORM o with pho t Two m countes	ACES Mograph) niles es s Road countr: Madiso	st of	Alabama County Madison For Mrs US ENTRY NUMBE US NWY 43	l at
1. (2)		ATES DEPA NATES DEPA NATIONAL REGISTE RY PHOT s - attach s - Rome Pord : Sec. : r limit s - Mond in 174 co6, Ceu	RTMENT OF PARK SERVI R OF HIST OGRAPH I to or enclos place 32, R1E; ts; on C	ORIC PL FORM o with pho t Two m countes	ACES Mograph) niles es s Road countr: Madiso	st of	Alabama County Madison For Mrs US ENTRY NUMBE US NWY 43	a DATE
2		ATES DEPA NATES DEPA NATIONAL REGISTE RY PHOT s - attach s - Rome Pord : Sec. : r limit s - Mond in 174 co6, Ceu	RTMENT OF PARK SERVI R OF HIST OGRAPH I to or enclos place 32, R1E; ts; on C	ORIC PL FORM o with pho t Two m countes	ACES Mograph) niles es s Road countr: Madiso	st of	Alabama County Madison For Mrs US ENTRY NUMBE US NWY 43	a DATE

Names:

Countess House

Places:

Madison County, AL

Types:

inventory

Hendricks, Thomas

John Ford Place

TARCOG

Frances Cabaniss Roberts Collection: Series 7, Box 4, Item 9Countess [John Ford] House, built circa 1822 - Madison Co. - Huntsville Site #25, Sec. 32, T2, R1EImage 7r07_04-00-009-0115ContentsIndexAbout

IGNIFICANCE	A CONTRACTOR OF THE OWNER		
PERIOD (Check Une or More as	Appropriate)	18th Century	20th Century
Pre-Columbiani 15th Century	15th Century 17th Century	2 19th Century	
SPECIFIC DATES (If Applica	ble and Known) C.R. 18	322	and the second
AREAS OF SIGNIFICANCE (CI	teck One or More as Appropri	ate)	Urbon Planning
Aber iginal	Education	Political	Other (Specify)
Prehistoric	Engineering	Religion/Phi-	
Historic	Industry	losophy Science	
Agriculture	Landscope	Sculpture	
Ar1	Architecture	Social/Human-	-
Commerce	Literature	itarian	
Communications	Rilitory	Theater	-
Conservation	Husic	Transportation	
in 1788 and d daughter of C	app. sames nop		
daughter of C John Ford hel Springs in 18	d Methodist Ep 07, one of the	iscopal classes earliest relig	at Indian lous exercis
daughter of G John Ford hel Springs in 18 of record in Built in the	d Methodist Ep 07, one of the the county. area of the cou	sconal classes	early dev

Names:

Ford, Hezekiah Ford, John

Roper, James, Captain

Roper, Marianne

Frances Cabaniss Roberts Collection: Series 7, Box 4, Item 9Countess [John Ford] House, built circa 1822 - Madison Co. - Huntsville Site #25, Sec. 32, T2, R1EImage 8r07_04-00-009-0116ContentsIndexAbout

1.1.1.1	Mds. Co. Hvl. Sec. 32, T2, R	Site #25	TTEM	9 Ite #25	1 million	
	ec. 52, 12, 5	TE		100 925		
		Sec. Sec.			-	
9. MAJOR BIB	LIOGRAPHICAL RI	EFERENCES	1015	- Participante - Conta	S. Com, Cont. S.	
Record	, James, A	Dream Co	ome Tri	ue, Huntsville,	Hicklin	
	II III III III		-			1.00
					1 67.1	1
10. GEOGRAPH	HICAL DATA TUDE AND LONGITU A RECTANGLE LOCA	DE COORDINAT	ES	DEFINING THE CEN	LONGITUDE COORDIN	ATES
CORNER	LATITUDE	LONGITU	OE	R DF LESS	TEN POINT OF A PRO	DE
NW	ens Minutes Seconds	Degrees Minutes	s Seconds	Degrees Minutes Seco	nds Degrees Minute	Seconds
NE		: :	St	and the second second	1	
SE SW	1 1 1			and the second second		A -
	E ACREAGE OF NOM			APPING STATE OR COUNT	T BOUNDARIES	
STATE:			CODE	COUNTY		CODE
3TATE: *		-	CODE	COUNTY:	65	CODE
STATE)			CODE	COUNTEL		CODE
-		1 1 1 1	CODE	COUNTY:	· · ·	CODE.
						CODE.
11. FORM PRE	TLE:	Read and a second	and the second			-
Mrs. Le	roy A. Sim	ms, Histo	orical	Research Coord	instore	
TARCOS	· · · · · · · · · · · · · · · · · · ·			and the second second	March 22	2,1974
Central	Bank Build	ilne. Sul	te 350			
CITY OR TONS	41			STATE	and share a state	6006
Huntsvi 12. STATE LIA	14e	RTIFICATION	-	Alabama NATIONAL REG	ISTER VERIFICATION	ON
As the desi	gnated State Liaiso	n Officer for th	ie Na-	I hereby certify that this	is property is include	d in the
89-665), I b	ereby nominate this	property for in	clusion	National Register.		
in the Natio	mal Register and ce	ertify that it has	s been	N. CARS		
forth by the	ccording to the critic National Park Serv	ice. The recor	mmended	Chief, Office of Arches	ology and Historic Pr	paervation
level of sig	nificance of this no	mination is:				
Nation	al 🔲 State		-	Date		
Name				ATTEST:	Strend of the	
Hant				ATTEST		
Title				and the second second		
				Keeper of 7	he National Register	i to be
				Date	1	

Names:

Record, James

Types:

inventory

Simms, Leroy A., Mrs. TARCOG

Frances Cabaniss Roberts Collection: Series 7, Box 4, Item 9Countess [John Ford] House, built circa 1822 - Madison Co. - Huntsville Site #25, Sec. 32, T2, R1EImage 9r07_04-00-009-0117ContentsIndexAbout

1	COUNTESS [-FORD] HOUSE 7 B+x 4 Mds. Co. Hvl. Site #25 ITEM 9 Sec. 32, T2, RIE
	Sec. 32, 12, RIE
TA	RCOG Place . 852 - 5228
FL	CHITECTURALHISTORICAL NOTES ELD SURVEYOR CORDING FORM Field Surveyors' Names: D. T. M.
	Historical Notes Number: 13 (Red Ink)
	Photograph Record Number: + + + / Roll (Blue Ink)
1.	Name: Jehn Ford_ Occustoss (Blue Ink)
2.	Location: Courtors have about 2 miles or High #31- 231 - This lane is to see high about have miles from Hunt-willing
3.	Owner of Property: <u>S.S. Counties</u>
4.	Geographical Data:
5.	Acreage:
6.	Classification: <u>Mard as house</u>
7.	Integrity: Porches Raw been asked -
	Form HS-1
	p. 1

Names:

Countess House Countess, S. S. Hendricks, J. John Ford House Thomas, A.

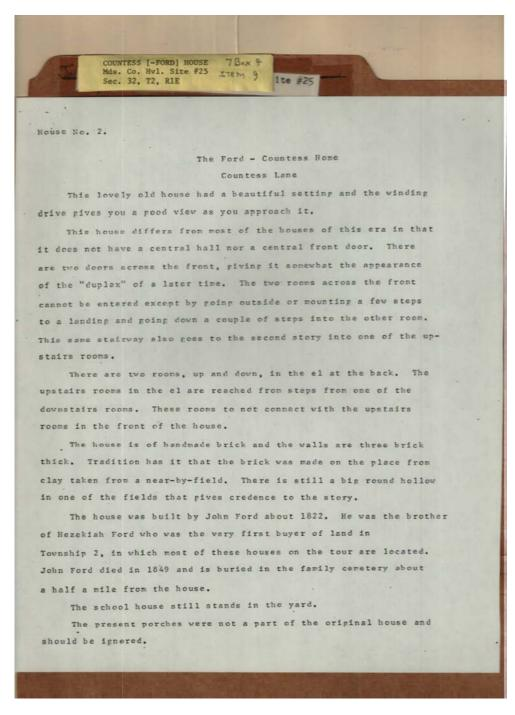
Frances Cabaniss Roberts Collection:Series 7, Box 4, Item 9Countess [John Ford] House, built circa 1822 - Madison Co. - Huntsville Site #25, Sec. 32, T2, R1EImage 10r0704-00-009-0118ContentsIndexAbout

COUNTESS [-FORD] HOUSE Mds. Co. Hvl. Site #25 Sec. 32, T2, RIE 7 Box 4 ITEM 9 1te #25 8. Condition: Run. dou Present Use: forme 9. Areas of Significance: Tues prequelly made 10. Bo area for seller Le One Alle built 182 webly nours muc place Malinel fored nea 11. Architectural Description: alory Kouse Levy of 12 Equer 1 aura de door one as no G TOF + Cost 6 brie n Levento plain 12. Sketches of structure or site when applicable: Date of Completion: Form HS-1 p. 2

Names:

Ford, John

Frances Cabaniss Roberts Collection:Series 7, Box 4, Item 9Countess [John Ford] House, built circa 1822 - Madison Co. - Huntsville Site #25, Sec. 32, T2, R1EImage 11r0704-00-009-0119ContentsIndexAbout



Names: Ford, Hezekiah Types: essay

Ford, John

Ford-Countess Home

Frances Cabaniss Roberts Collection: Series 7, Box 4, Item 9Countess [John Ford] House, built circa 1822 - Madison Co. - Huntsville Site #25, Sec. 32, T2, R1EImage 12r07_04-00-009-0120ContentsIndexAbout

COUNTE Mds. C Sec. 3	SS [-FORD] HOUSE o, Hvl. Site #25 2, T2, RIE	7 Bax 9	Ite #25	-	
TARCOG			April 19		
HISTORICAL NOTES HISTORICAL RESEA VERIFIED DOCUMEN	RCH COORDINATOR		County Coordinator's	: Madison	
		Historical	Name: Notes Number:	The second second	H. Simms
		Photograph	Record Number:		Roll 2
1. Name:	Tohn Ford - 1			(Blue Ink)	
				an mar	
			-		
2. Location: _ 6 miles	Romites nor	the of Hun	Hory 4 31 - 231	antoss La 2miles	ton Counters.
12, Lec -	2 RiE				-
		1 1	1		TRANS, THE
3. Classificatio	m: Ducidin	14 US0d d	5 noma		
3. Classificatio		19, used a	5 11:0019		
3. Classificatio		1 <u>9, used a</u>	5 15920		
3. Classificatio		1 <u>9</u> , used a	5 15000		
3. Classificatio		i ² . ncea a	5 1000		
3. Classificatio		i ² , usea d	<u>5 None</u>		
3. Classificatio		<u>G</u> , used d	<u>5 None</u>		
				phone 852	- 5 2 2 8
 Classification Classification<td>perty: <u>S-S</u></td><td>5. Count</td><td><u>435</u></td><td>phone \$52</td><td>-522.8</td>	perty: <u>S-S</u>	5. Count	<u>435</u>	phone \$52	-522.8
	perty: <u>S-S</u>	5. Count	<u>435</u>	phono 852	-522.8
4. Owner of Proj	perty: <u>S-S</u> <u>Crus</u> <u>Me</u> s	5. Count	ess Ala-		
	perty: <u>S-S</u> <u>Crus</u> <u>Me</u> s	5. Count	ess Ala-		
4. Owner of Proj	perty: <u>S-S</u> <u>Crus</u> <u>Me</u> s	5. Count	ess Ala-		
4. Owner of Proj	perty: <u>S-S</u> <u>Crus</u> <u>Me</u> s	5. Count	ess Ala-		
4. Owner of Proj	perty: <u>S-S</u> <u>Crus</u> <u>Me</u> s	5. Count	ess Ala-		
4. Owner of Proj	perty: <u>S-S</u> <u>Crus</u> <u>Me</u> s	5. Count	ess Ala-		
4. Owner of Proj	perty: <u>S-S</u> <u>Crus</u> <u>Me</u> s	5. Count	ess Ala-		
4. Owner of Proj	perty: <u>S-S</u> <u>Crus</u> <u>Me</u> s	5. Count	ess Ala-	Conthouse	

Names:

Countess House

Countess, S. S.

Ford, John

Simms, Martha H.

Places:

Madison County, AL

Types:

inventory

Frances Cabaniss Roberts Collection: Series 7, Box 4, Item 9Countess [John Ford] House, built circa 1822 - Madison Co. - Huntsville Site #25, Sec. 32, T2, R1EImage 13r0704-00-009-0121ContentsIndexAbout

COUNTESS [-FORD] HOUSE Mds. Co. Hvl. Site #25 Sec. 32, T2, RIE 7 Box 4 ITEM 9 1te #25 6. Representation in Existing Surveys: MC.141, # 7A of Meridianville Site C-2,1965. 7. Description: _ Condition - run - down bour nel would along hrisk time 1 atte 4 chin 324 ester 1 interes Cut eta 1000 900 2 men 2 lastere Freek Revinel Jedul much m igger anda raised toneld. I going down a few sters landing an A. connect in the yord, From 2. stores Achool force still stands Frome Speds how here attended to early in Historical Significance A. Period: ca. 1822. B. Specific Dates: John Ford built house con 1822 B 17 06, 8-1849 Brother of Alexabiants tord who was first buyer & land. 22 Amst The Individent, mairine Roya ford, diel 1872. Barry 17 Cast . Jas. Rager Form HS-3 p. 2

Names:

Ford Home Features Ford, Hezekiah

Types:

inventory

Ford, John

Ford, Marianna Roper

Frances Cabaniss Roberts Collection:Series 7, Box 4, Item 9Countess [John Ford] House, built circa 1822 - Madison Co. - Huntsville Site #25, Sec. 32, T2, R1EImage 14r0704-00-009-0122ContentsIndexAbout

COUNTESS [-FORD] HOUSE 7 Box 4 Mds. Co. Hvl. Site #25 ITEM 9 Sec. 32, T2, RIE 7B.x 4 1te #25 8. Historical Significance (continued) C. Areas of Significance: _______ 1 Litaine D. Statement of Significance: John ford, one of frist settled a Trynuly property Bright maturies for house come typ Ind. plane, webding day of Form HS-3 p. 3

Names:

Ford, John

Frances Cabaniss Roberts Collection: Series 7, Box 4, Item 9Countess [John Ford] House, built circa 1822 - Madison Co. - Huntsville Site #25, Sec. 32, T2, R1EImage 15r07_04-00-009-0123ContentsIndexAbout

4	COUNTESS [-FORD] HOUSE Mds. Co. Hvl. Site #25 Sec. 32, T2, R1E	7 Box 4 ITEM 9 Ite	#25	
9. Speci	fic Bibliographical Refe	rence:		
_	Pund gen-			
=				
-				
=				
=				
• =				
10. Verif	ied Geographical Data:			
E				
=				
_				
Date of Com	pletion:			Form HS-3
- He fi				p. 4
STATISTICS.				



Frances Cabaniss Roberts Collection:Series 7, Box 4, Item 9Countess [John Ford] House, built circa 1822 - Madison Co. - Huntsville Site #25, Sec. 32, T2, R1EContentsIndexAbout

Table of Contents

 Image 1
 (r07_04-00-009-0108)

 Image 2
 (r07_04-00-009-0109)

 Image 3
 (r07_04-00-009-0110)

 Image 4
 (r07_04-00-009-0111)

 Image 5
 (r07_04-00-009-0112)

 Image 6
 (r07_04-00-009-0113)

 Image 7
 (r07_04-00-009-0115)

 Image 8
 (r07_04-00-009-0116)

 Image 9
 (r07_04-00-009-0117)

 Image 10
 (r07_04-00-009-0118)

 Image 11
 (r07_04-00-009-0119)

 Image 12
 (r07_04-00-009-0120)

 Image 13
 (r07_04-00-009-0121)

 Image 14
 (r07_04-00-009-0122)

 Image 15
 (r07_04-00-009-0122)

Table of ContentsName & Place IndexAbout the Collection

Frances Cabaniss Roberts Collection:Series 7, Box 4, Item 9Countess [John Ford] House, built circa 1822 - Madison Co. - Huntsville Site #25, Sec. 32, T2, R1EContentsIndexAbout

Name & Place Index

Countess Home Features <u>3</u> Countess Home <u>2</u>, <u>4</u> Countess House <u>1</u>, <u>6</u>, <u>9</u>, <u>12</u> Countess, S. S. <u>2</u>, <u>9</u>, <u>12</u> Ford Home Features <u>13</u> Ford, Hezekiah <u>7</u>, <u>11</u>, <u>13</u> Ford, John <u>1</u>, <u>2</u>, <u>7</u>, <u>10</u>, <u>11</u>, <u>12</u>, <u>13</u>, <u>14</u> Ford, Marianna Roper <u>13</u> Ford-Countess Home <u>11</u> Hendricks, J. <u>9</u> Hendricks, Thomas <u>6</u> John Ford House 9 John Ford Place 1, 6 Madison County Historical Survey 2 Madison County, AL 1, 2, 6, 12 Record, James 8 Roper, James, Captain 7 Roper, Marianne 7 Simms, Leroy A., Mrs. 8 Simms, Martha H. 12 TARCOG 2, 6, 8 Thomas, A. 9

Frances Cabaniss Roberts Collection

Preferred Citation: Frances Cabaniss Roberts Collection, Archives and Special Collections, M. Louis Salmon Library, University of Alabama in Huntsville, Huntsville, AL.

Collection Scope and Content: The Collection of 114 Linear ft. includes a total of 156 Archival Boxes. The Frances Cabaniss Roberts collection covers the historical records of the Cabaniss Roberts family. This collection contains extensive correspondence records of the Cabaniss Roberts family circa 1830 to 1930.

Archives/Special Collections Access Restrictions: None

Conditions Governing Use: This material may be protected under U. S. Copyright Law (Title 17, U.S. Code) which governs the making of photocopies or reproductions of copyrighted materials. You may use the digitized material for private study, scholarship, or research. Though the University of Alabama in Huntsville Archives and Special Collections has physical ownership of the material in its collections, in some cases we may not own the copyright to the material. It is the patron's obligation to determine and satisfy copyright restrictions when publishing or otherwise distributing materials found in our collections.

Provenance: Gift of Johanna Shields on October 28, 2006.



The UAH Archives and Special Collections M. Louis Salmon Library